

NACD - 2018

CITY OF KALAMAZOO, MICHIGAN

RESOLUTION NO. 18-60

A RESOLUTION AFFIRMING THE ADOPTION OF A SUB-PLAN TO THE CITY OF KALAMAZOO'S COMPREHENSIVE PLAN (THE NORTHSIDE NEIGHBORHOOD PLAN)

Minutes of a regular meeting of the City Commission of the City held on <u>September 4, 2018</u> at 7:00 p.m., local time, at the City Hall.

PRESENT, Commissioners: Anderson, Cooney, Cunningham, Sykes, Urban, Vice Mayor Knott, Mayor Hopewell

ABSENT, Commissioners: None

WHEREAS, the Comprehensive Plan is a living document intended to be amended and updated with changing conditions; and

WHEREAS, the Northside Neighborhood Plan has been reviewed by neighboring townships and jurisdictions, as well as the Kalamazoo County Metropolitan Planning Commission, and was received favorably by those jurisdictions; and

WHEREAS, pursuant to Michigan Planning Enabling Act (PA 33 of 2008) the Kalamazoo City Planning Commission held a public hearing on August 2nd, 2018, and recommended unanimously to the City Commission to confirm the approval of the sub plan

WHEREAS, the Northside Neighborhood Plan constitutes a public purpose, and:

- a. The sub plan is consistent with the Imagine Kalamazoo Strategic Vision and Imagine Kalamazoo 2025 Comprehensive Plan. Elements of the plan seek to promote economic vitality, create complete neighborhoods, and create inviting public places which are stated goals of the Comprehensive Plan; and
- b. This sub plan was created with a large amount of public input from those who live, work, and own property in the area; and
- c. The Northside Neighborhood of Kalamazoo is a geographic area less than the entire planning jurisdiction, and has unique physical characteristics that necessitate a more intensive planning process;

NOW, THEREFORE, BE IT RESOLVED:

The Northside Neighborhood Plan sub-plan to the City of Kalamazoo's 2025 Comprehensive Plan, as recommended by the Planning Commission and City Administration, is hereby approved. The above resolution was offered by <u>Commissioner Cunningham</u> and seconded by <u>Commissioner Anderson</u>.

AYES, Commissioners: Anderson, Cooney, Cunningham, Sykes, Urban, Vice Mayor Knott, Mayor Hopewell

NAYS, Commissioners: None

ABSTAIN, Commissioners: None

RESOLUTION DECLARED ADOPTED.

CERTIFICATE

The foregoing is a true and complete copy of a resolution adopted by the City Commission of the City of Kalamazoo at a regular meeting held on <u>September 4, 2018</u>. Public notice was given and the meeting was conducted in full compliance with the Michigan Open Meetings Act (PA 267, 1976). Minutes of the meeting will be available as required by the Act.

Scott A. Borling, City Clerk

 ${f \mathbb N}$ orthside ${\Bbb A}$ ssociation for ${f \mathbb C}$ ommunity ${f \mathbb D}$ evelopment

Northside Association for Community Development Board of Directors

Mildred Smith, President Shirley Gordon, Vice President Aminal I. Shakir, Treasurer Antonio Mitchell, Secretary James Pitts, Director Orlando Little, Director Earnest Hightower, Director Tiffany M. Bell , Director

Mattie Jordan-Woods, Executive Director

Contact

NACD 612 N. Park Street Kalamazoo, MI 49007 269-344-5490 northsidenacdkal.org

Table of Contents

Introduction & Alignment with Strategic Vision	page 6
Plan Updates & Engagement	page 7
Northside Strategies & Actions	page 8
Northside Planning Areas	page 16
Appendices 1. Northside Neighborhood Demographics	page 21
2. MiNeighborhood Plan (2014)	

3. Connecting the Dotes: Northside Neighborhood Plan (2009)

Northside Association for Community Development

Introduction

Neighborhood plans are the road map to help residents and neighborhood leaders identify where the neighborhoods should go in the future. The 2018 Northside Neighborhood plan has updated recommendations and goals to be focused short term actions. At three community meetings residents defined immediate actions for a specific corridor area called the Northside Cultural Business District. This plan will be adopted into the 2025 Master Plan.

The 2018 plan for the Northside builds on four (4) Strategic Goals:


- 1. Increase the number of resident owned businesses, especially those by African Americans & low income residents.
- 2. Preserve existing housing and build new housing to accommodate all resident needs.
- 3. Make enjoyment of the arts, culture, and open space part of the northside neighborhood way of life
- 4. Strengthen support systems for workforce development, safety, and youth programming.

Alignment with Strategic Vision	Strategic Vision Goals	Shared Prosperity	Connected City	Inviting Public Places	Environmental Responsibility	Safe Community	Youth Development	Complete Neighborhoods	Strength Through Diversity	Economic Vitality	Good Governance
Northside Neighborhood Plan Update Strate	gies	SP	CC	IPP	ER	SC	YD	CN	SD	EV	GG
Increase the Number of Resident Owned Businesses, Especially Those by African Americans & Low Income Residents.		•	•	•				•	•	•	
Preserve Existing Housing and Build New Housing to Accommodate All Resident Needs.						٠		•			
Make Enjoyment of the Arts, Culture, and Open Space Part of the Northside Neighborhood Way of Life.				•				•	•		
Strengthen Support Systems for Workforce Development, Safety, and Youth Programming.		•				•	٠			٠	

This neighborhood plan aligns with the strategic vision goal Good Governance by following an inclusive and transparent planning process.

Updating the Neighborhood Plan

Plan Updates & Engagement



2009

Northside **Neighborhood Plan**

Two neighborhood meetings with roundtable discussions



2014-2015

MiNeighborhood Plan

Committees were • created around the plan's 4 strategic areas



2016-2017

Imagine Kalamazoo

- Community meetings
- Neighborhood

IMAGINE

2018

Neighborhood Plan Update

- Three • neighborhood meeting
- Presentation to . NACD Board







Northside Association for Community Development

Strategy 1. Increase the Number of Resident Owned Businesses, Especially Those by African Americans & Low Income Residents.

Update Zoning

ACTION	NEIGHBORHOOD	CITY ROLE	TIMELINE	FUNDING
Allow for mixed use development to support new resident owned businesses and affordable housing options	Support for mixed use buildings	Rezone the NCBD area with options for business and housing development	Summer 2018	No Cost

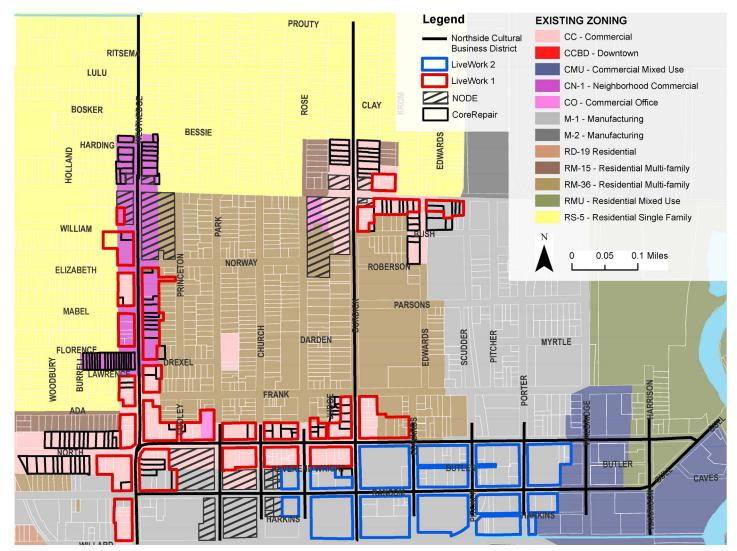
Establish Northside Cultural Business District Authority

ACTION	NEIGHBORHOOD	CITY ROLE	TIMELINE	FUNDING
Create the NCBDA	Attend Commission meeting to voice support	Notice property owners, present to Commission	Summer 2018	No Cost
Select the Board	Property Owners, Business Owners, and Residents apply to be on the Board.	Mayor appoints Board members; Create the Board with 75% residents and 25% property owners	Fall 2018	No Cost
Develop Branding for the NCBD	Coordinate the artwork and voting for the new NCBD logo and banner locations	Support initiative with funding	Summer 2018	\$5000
Develop a TIF Plan	NCBDA Board will set funding priorities and review projects for budgeting	Assist as necessary	Fall/Winter 2018	No Cost

Action: Support Mixed Use Development

Zoning adjustments in and adjacent to the NCBD will remove barriers to economic development and help the Northside meet its vision for walkable streets providing for a mix of uses and housing that meets the needs of all its residents. Current zoning districts, including manufacturing (M1) and Community Commercial (CC), allow a wide range of intense commercial and manufacturing and do not promote development compatible with walkability and neighborhood scale.

Three new zoning districts are being considered for the NCBD, Node, Live Work 1, and Live Work 2 (mapped as proposed below). These districts focus on promoting a mix of uses (residential, commercial, maker spaces, and clean industrial) and guide buildings to be built with little or no setback from the street with clear front entrances and storefront windows.



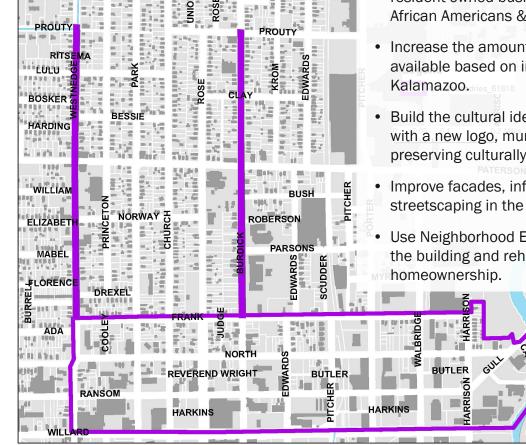
Parcels To Be Considered For Immediate Zoning Changes

Manthe Adentific People Helping People" Since 1981

Action: Northside Cultural Business District Authority

The Northside Cultural Business District Authority (NCBDA) will use financial incentives funded through the Authority Board to implement the plan strategies. Below are listed the priorities from the community that will be funded.

Proposed Authority Boundaries





Northside Cultural Business District

Authority Priorities

- · Financial incentives to increase the number of resident owned businesses, especially those by African Americans & low income residents.
- Increase the amount of affordable housing available based on income levels in the City of
- Build the cultural identity of the neighborhood with a new logo, murals, art installations, and preserving culturally significant places.
- Improve facades, infrastructure, sidewalks, and streetscaping in the District.
- Use Neighborhood Enterprise Zone to support the building and rehabilitation of affordable

GULL SE

HOTO

10 NORTHSIDE NEIGHBORHOOD PLAN - 2018

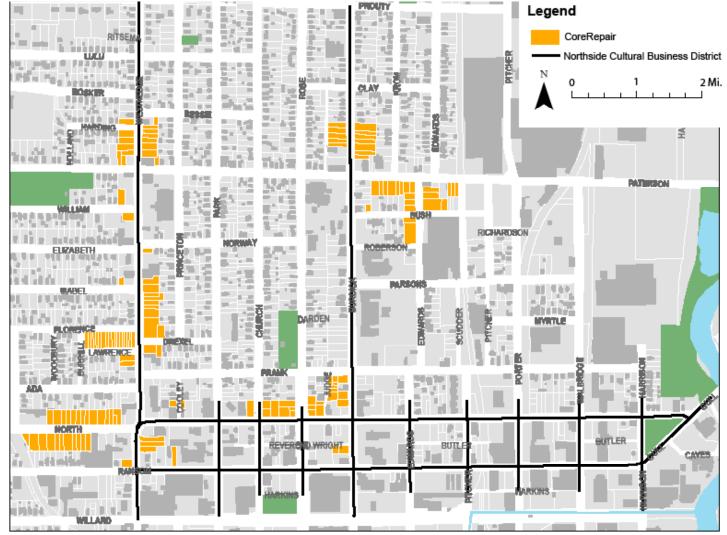
Strategy 2. Preserve Existing Housing and Build New Housing to Accommodate All Resident Needs.

Perserve Single Family Housing						
ACTION	NEIGHBORHOOD	CITY ROLE	TIMELINE	COSTS		
Change zoning to preserve existing single family housing "Core Repair" map on page 9	Support zoning of housing back to residential	Rezone the housing back to residential that is currently non-conforming	Summer 2018			
Change zoning to allow for infill of affordable single family housing throughout the neighborhood	Support zoning when presented to Commission	Change zoning to eliminate barriers	Summer 2018			
Put a Neighborhood Enterprise Zone in place to support homeownership of new and rehabilitated homes in the Northside	Partner in program development and administration	Partner in program development and administration	Establish within 3 years			
Create Affordable Housi	ng Opportunit	ies				
Support small scale local development and housing infill	Attend trainings, develop small scale (duplex, triplex, quad) developments	Provide trainings in the neighborhood to create small scale development and housing infill	Trainings will begin Fall 2018 and 2019			
Create long term affordable housing	Develop affordable housing based on income levels of the City of Kalamazoo	Support with resources and coordination of projects as necessary	Ongoing	\$\$\$		
Address Existing Housing Conditions						
Identify funding to help existing homeowners with repairs	Grant funding to homeowners for repairs as available	Partner in program development and administration	Ongoing	\$\$\$		
Increase participation in registered rental program	Report unregistered rentals to City	disseminate information about rental program	Ongoing	\$		



Action: Preserve Housing (Core Repair)

The existing commercial and manufacturing zoning districts throughout the Northside serve as barriers to the preservation of existing housing and the development of new housing to meet the neighborhood's needs. Many of these areas were noted through the Neighborhood Plan update process and are noted as yellow in the map below. To remove this barrier, these areas will be rezoned to districts that permit and promote residential uses.



Parcels To Evaluate For Residential Use and Preservation

12 NORTHSIDE NEIGHBORHOOD PLAN - 2018

Strategy 3. Make Enjoyment of the Arts, Culture, and Open Space Part of the Northside Neighborhood Way of Life

Inventory Opportunities to Add Parks and Open Spaces						
ACTION	NEIGHBORHOOD	CITY ROLE	TIMELINE	COSTS		
Participate in the update of the Parks and Rec Master Plan to support cultural heritage and resident activity of Northside	Attend community meetings to provide feedback and inform plan	Incorporate resident input into the plan	March 2019			
Develop Community Use	es in Available	Spaces				
Inventory Available Spaces for a variety of Community needs: teens, youth, seniors, and activities	Determine what available spaces there are throughout the neighborhood	Assist as needed	2019 priority			
Create More Arts and C	ulture Progran	nming				
Locate property to install murals throughout the Northside	Identify locations and artists for murals, install murals	Assist as needed	Ongoing	\$\$		
Support the development of more culturally significant spaces	Identify property and locations for more cultural and historical artwork by resident artists	Assist as needed	Ongoing	\$\$z		

Strategy 4. Strengthen Support Systems for Workforce Development, Safety, and Youth Programming

Expand Youth Programs to Support Education in Entrepreneurship and S.T.E.M

ACTION	NEIGHBORHOOD	CITY ROLE	TIMELINE	COSTS
Expand S.T.E.M offerings for youth in the neighborhood to learn about careers	Develop partnerships to expand S.T.E.M programming		Ongoing	\$

Develop Local Communication Vehicles to Connect Residents with Resources and Service Providers

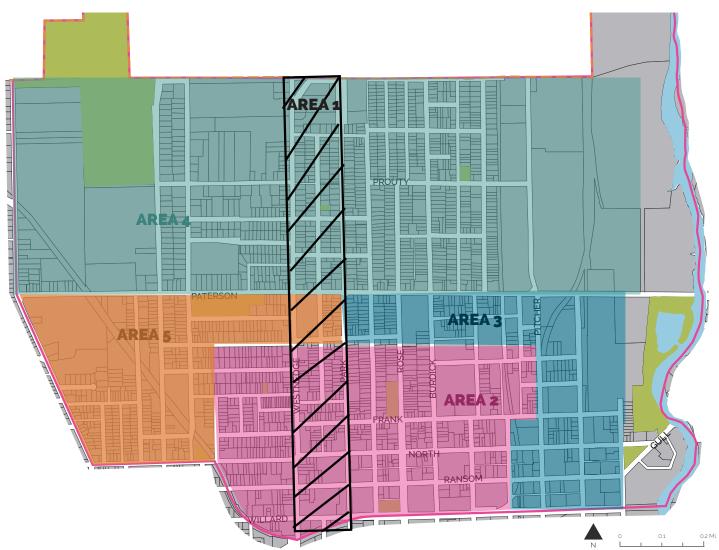
Coordinate local service providers for	Provide resource lists,			
residents that provide a variety of services	events, and contacts	Assist as needed	Ongoing	\$
that have been requested	for residents			

Establish a Center for Working Families to connect residents with job training and placement, financial education, and other programs that increase household wealth

	Create Center for Working Families	Establish Center and programming	Assist as needed	Ongoing	\$\$
--	------------------------------------	----------------------------------	------------------	---------	------

Planning Areas

The 2009 Northside Neighborhood Plan divided the neighborhood into overlapping planning areas. These planning areas allow residents to pin point targeted infrastructure and community needs that impact their daily lives. NACD presented these areas along side the issues and goals from the 2009 Neighborhood Plan. Residents provided feedback, confirming that the issues and goals remained the same and identifying new issues that had arisen since the 2009 planning process. The pages have been updated to reflect new input from the 2018 meetings.



Northside Planning Areas

"People Helping People" Since 1981

Northside Association for Community Development

Planning Area 1

Planning Area 1 encapsulates Westnedge and Park, two corridors that have a mix of commercial and residential uses and serve as some of the main connectors between Northside and downtown Kalamazoo.

HOUSING

- Increase housing on Park Street
- · Don't want to see businesses in front of homes
- · Make homes look like homes, businesses look like businesses
- Repair/demolish apartments by Westnedge and Lawrence
- Provide opportunity and encourage homeowners next to vacant lots to purchase the lot
- · Provide mortgage and home buying skills
- · Convert old homes to museum/art centers
- Rezone apartment complex on Lawrence to residential (2018)

PUBLIC IMPROVEMENTS

- Better street signs
- · Improve street signage (welcome, guide to businesses)
- · Historical lighting along Westnedge and Park
- · Homes historically preserved
- Develop cleaning program
- · Need speed bump by highway
- Increased lighting
- Plant trees
- · Improve walking area on Willard near RR tracks
- · Green space/parks
- Improve overall appearance and cleanliness
- Trim and remove trees (2018)
- Street cleaners service area on a *Regular* schedule (2018)
- Remove loading zone signs from entire area (2018)
- Replace old telephone and utility poles and wiring (2018)
- Help residents with fencing and landscaping (2018)

ECONOMIC DEVELOPMENT

- More businesses
- Make a directory of local businesses
- Strip malls, shopping centers
- Street fairs

PUBLIC SERVICES

- Programs for youths
- Increase public safety presence
- Increase street cleaning (weekly)
- Safe, well-lit bicycle path

SPECIAL GROUPS

- Programs for youth
- Educate youth on available services
- · Mentoring life skills for teens
- Better curb cuts for wheelchairs

- · Roller skating rink
- Video store
- Shoe repair
- Cleaners
- Boutiques
- Laundromats
- Restaurants for family dining
- Different styles of restaurants including steak houses, chicken and buffets

Planning Area 2

Planning Area 2 is a fairly commercial area of the Northside, especially on the streets North, Ransom, Rose and Burdick. Parts of Area 2 overlap with Area 1 as well as Areas 5 and 3. Area 2 includes three parks and though heavily commercial, there are some existing houses in Planning Area 2.

HOUSING

- Mixed income houses between Willard and Frank
- Need program to renovate vacant homes
- Tear down abandoned properties
- Make landlords/homeowners more responsible
- Inclusionary housing zone (mix of all income levels)

PUBLIC IMPROVEMENTS

- Increased lighting
- Employment training facility
- Place trash cans in public areas/pick up on garbage day
- · Improve curb cuts for wheelchairs
- Walking trail
- Museum (Northside history)
- Art Institute

ECONOMIC DEVELOPMENT

- More stores
- Create training program to teach plumbing, electrical, painting, etc
- Support homeownership programs
- Need more business funding (2018)

PUBLIC SERVICES

- · Increase leaf/brush pick-up to deter blocked drains
- Get rid of overnight street parking ordinance
- Increase regulations for speeding
- Enforce littering codes
- Increase public safety presence

SPECIAL GROUPS

- Assign youth to pick up litter
- Encourage arts and culture for all ages and needs
- Teen recreation center
- Provide playground equipment/park activities for children with special needs
- · Fix sidewalks and curbs for wheelchair bound residents
- Make time for kids to go inside (2018)

- Skating rink
- Water park
- Banquet hall
- Indoor track
- Fitness center
- Hardware
- Building supply
- Go carts
- Arcades

"People Helping People" Since 1981

Monthside Association for Community Development

Planning Area 3

Planning Area 3 incapsulates a part of Northside with a diverse mix of uses. It covers the commercial corridors of Westnedge, Park, North, Ransom and Burdick, a large amount of old industrial buildings, as well as single family and new multi family housing. This Planning Area overlaps with Planning Areas 1 and 2.

HOUSING

- Too many vacant lots
- Create an exterior paint program
- · Get rid of bad tenants; i.e. drug dealers
- Build townhouses to replace demolished rentals
- Make landscaping similar
- Design new homes to look like older ones (in all areas)
- Build homes for seniors and handicapped

PUBLIC IMPROVEMENTS

- Create and put up signs to tell dog owners to clean up
- Walking trail in LaCrone Park
- More playground equipment in LaCrone Park
- More lighting
- Make more Parks for kids (2018)
- Lighting in Verburg Park along the trail. (2018)

ECONOMIC DEVELOPMENT

- Conference center/office building
- Refurbish abandoned factories
- Purchase abandoned factories
- · Create training programs that partner with area businesses
- Co-op ventures to create jobs
- Youth training center at Frank and North Streets
- Purchase abandoned factories only if they do not want them (2018)

PUBLIC SERVICES

- Better lighting
- Fine property owners who do not remove snow from sidewalk
- Dispatch police faster

SPECIAL GROUPS

- Build gymnasium for youth
- Provide high-tech training for youth
- Develop programs to help youth
- Playground equipment for special needs children

- Entertainment complex
- Outdoor track
- Fun park (water, go cart, etc)
- Multi-use building
- Bowling alley

Planning Area 4

Planning Area 4 covers the northern section of the Northside Neighborhood. This is a mainly residential area bounded by Douglas to the west, the northern edge of the City, Paterson to the South and the Kalamazoo River to the east.

HOUSING

- Beautify/develop building across from Galilee Church
- · Program to help homeowners get homes painted
- Help homeowners buy vacant lots next to them
- New housing should not be too intense/dense
- · Replace rentals with rentals, so all can afford to live here
- Mixed housing (cost and types)

PUBLIC IMPROVEMENTS

- Remove fallen trees
- Bicycle trails
- Do not increase number of stores that sell liquor (set limits)
- Upgrade sidewalks
- · Improve handicapped curb cuts
- Increased lighting
- Provide a place for seniors and children to walk
- Picnic tables at LaCrone Park
- Plant flowers in the park
- Reclaim park area behind Pattwood Apts
- More shopping opportunities
- Clean-up program
- Create sculpture/fountain at highway gateway
- Upkeep of bus stops (2018)

ECONOMIC DEVELOPMENT

- Increase businesses
- Support existing businesses
- Improve light industrial area

PUBLIC SERVICES

- Create center for driver's education
- Increase street cleaning
- More mailboxes/mail center
- Local recycling center
- Recycling education
- Repair broken sidewalks
- Place trash cans on every corner
- Fine landlords that continuously rent to drug dealers
- Sidewalks on Woodward

SPECIAL GROUPS

- Mentor programs for teens
- Babysitting course
- · Hold contest for "gateway" sculpture/fountain design
- Create youth athletic leagues for all seasons and various sports
- More programs for youth (2018)

- Gas station
- Golf course
- Baseball field
- Drive-in movie theater
- Amusement park

Northside Association for Community Development



Planning Area 5 encapsulates the southern half of the Northside neighborhood. It overlaps with Planning Areas 1, 2, and 3. Area 5 also covers a pocket of strong single family housing.

HOUSING

Harrison and North Streets - townhouses •

PUBLIC IMPROVEMENTS

- · Signs, directions to businesses, centers, etc
- Better street lights ٠

ECONOMIC DEVELOPMENT

- Vocational/technical skills center
- Purchase vacant property •

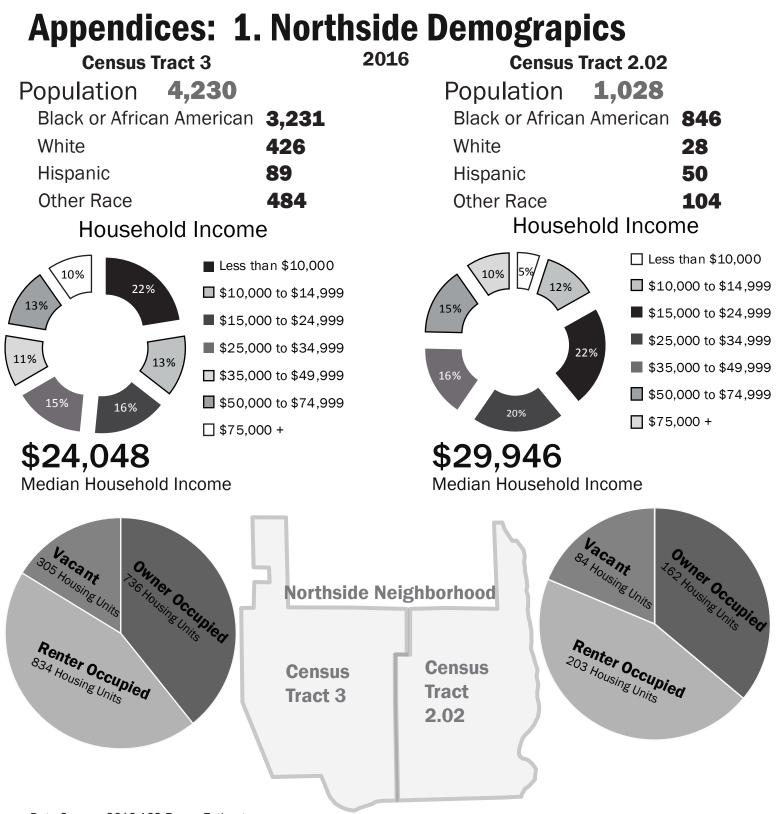
PUBLIC SERVICES

- More street lights •
- Improve sidewalks on Frank Street
- More public safety patrol

SPECIAL GROUPS

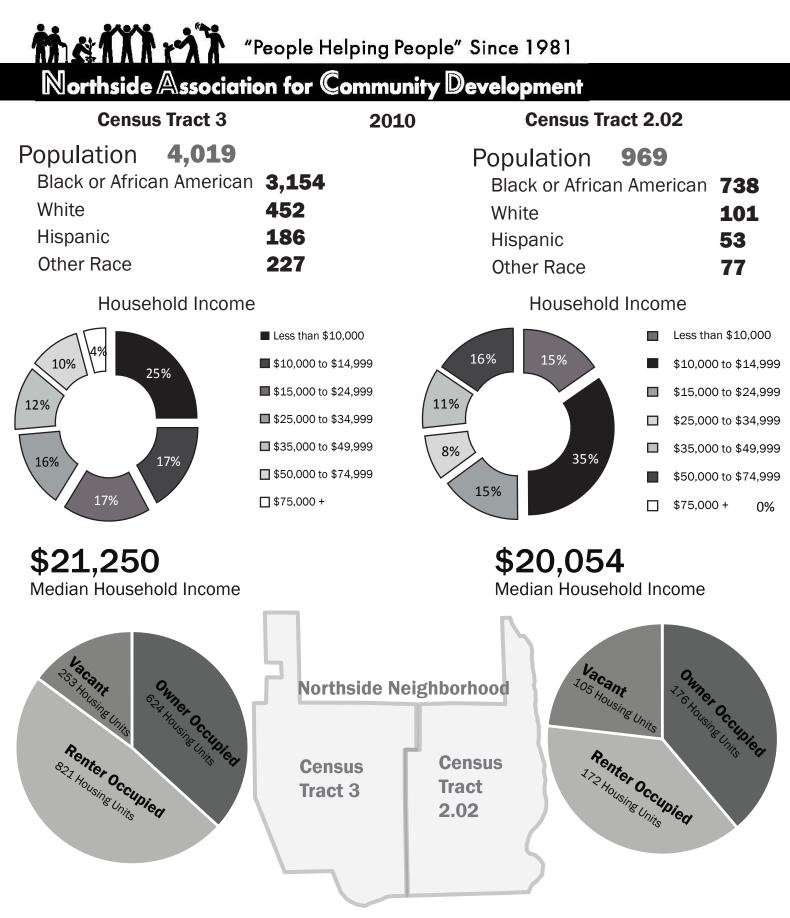
- · Boys and girls club
- · Programs for youth
- "Court house" type recreational center

- Use available space for mixed uses, not only "light industrial," but also for housing, recreation, office space and retail. Name the whole complex after a worthy Northsider. Poll community for name.
- ٠ Rename a street



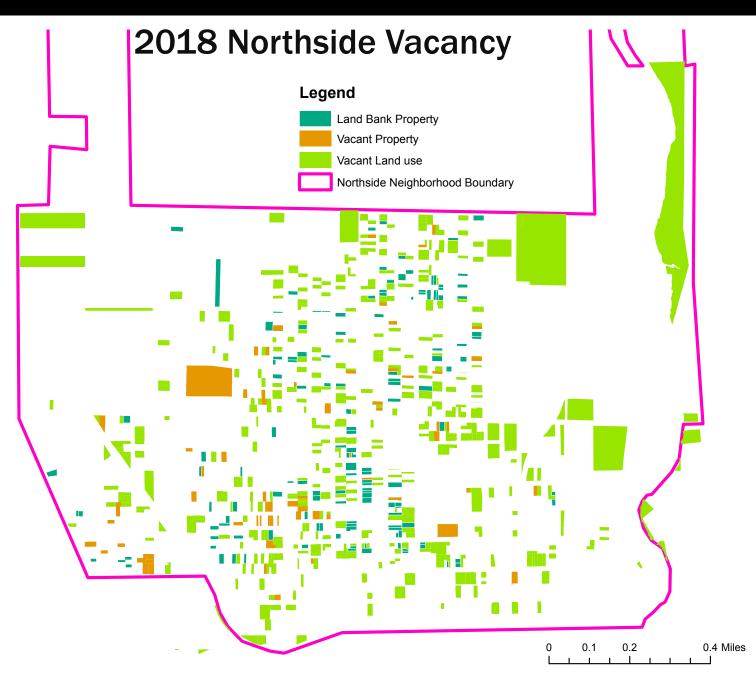
Data Source: 2016 ACS 5 year Estimates

The Census defines a **household** to include all the people who occupy a housing unit. (People not living in households are classified as living in group quarters.) A housing unit is a house, an apartment, a mobile home, a group of rooms, or a single room occupied (or if vacant, intended for occupancy) as separate living quarters.



Data Source: 2010 Census; 2010 ACS 5 year estimates

The Census defines a **housing unit** as a house, an apartment, a group of rooms, or a single room occupied or intended for occupancy as separate living quarters



There are approximately

721 Vacant Parcels in Northside

> **30** Houses demolished 2012-2018

219

are vacant structures

502 are vacant land

1,785 Total houses in Northside

Northside Cultural Business District

Mission: Create/promote economic growth through the development of new and long term jobs and companies owned and operated by Northside residents and encourage new resident investments/ business owners while decreasing instances of gentrification

Boundaries: Willard, North, Westnedge, Burdick, Prouty

(Special Service Area Boundaries)

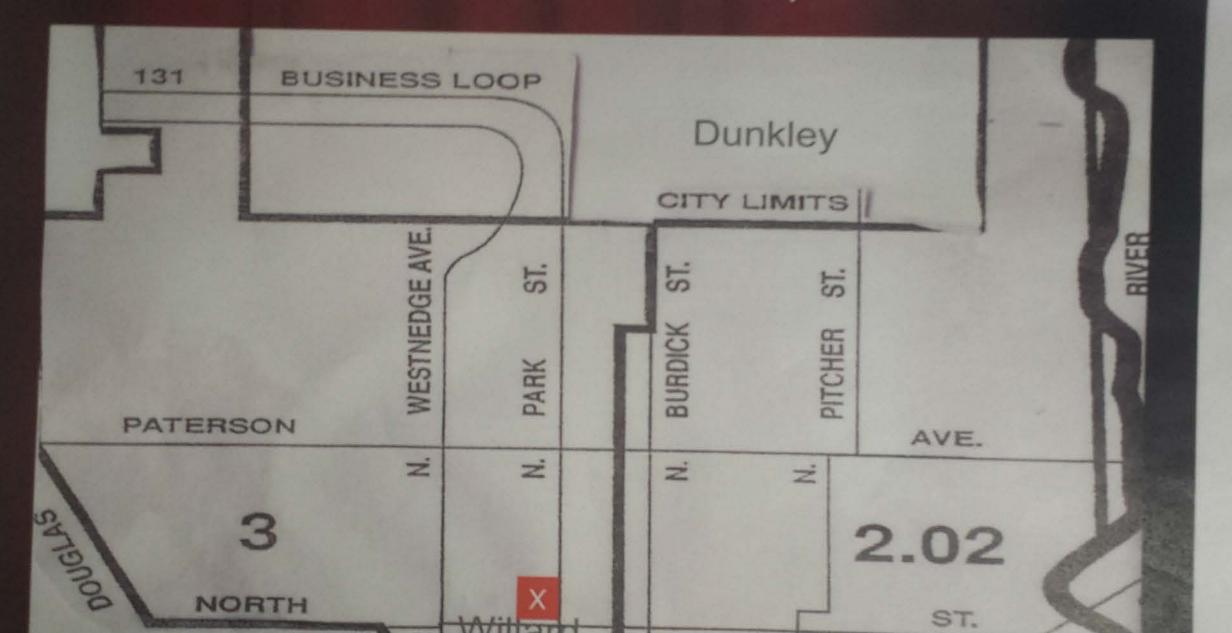
South: Willard Street

North: North Street

East: Burdick Street

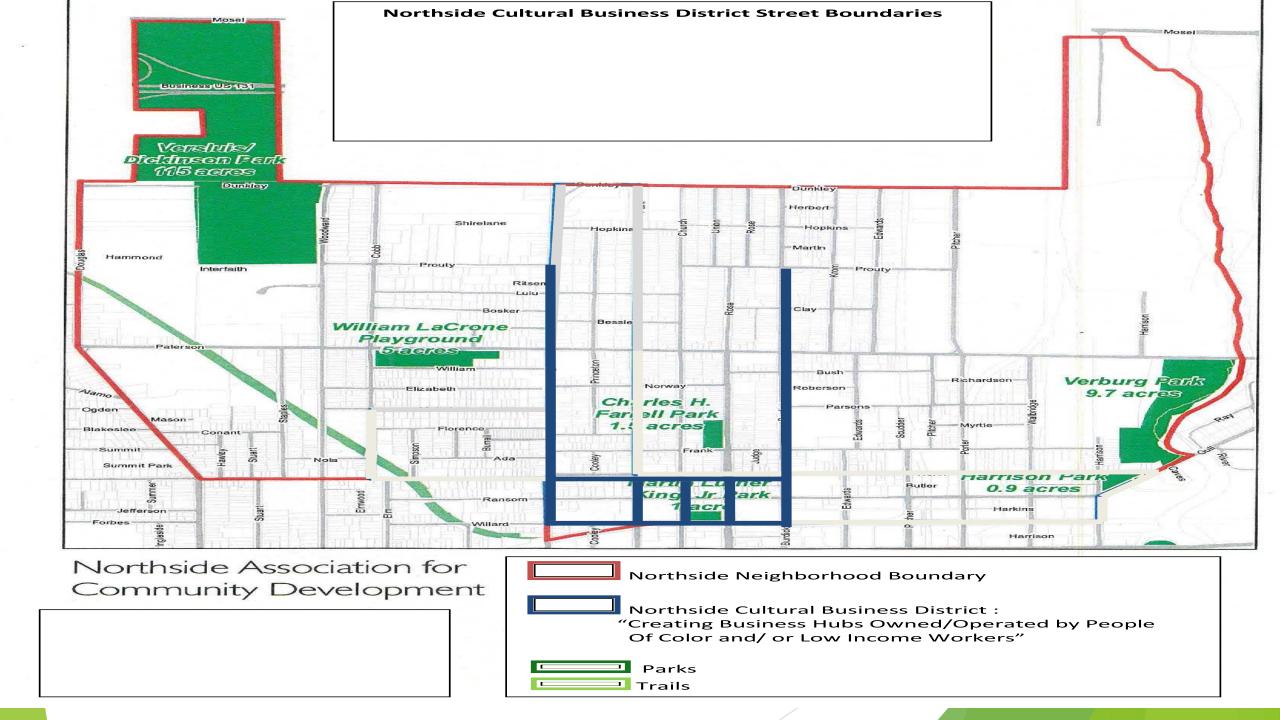
West: Westnedge

Northside Neighborhood "Gateway to Downtown"



Why Do It?

- Lack of Northside resident owned businesses, particularly African American and Low Income Workers
- Increase opportunities to improve health and increase wealth of Northside residents and sustainable income for Northside organizations
- Loss of Cultural Identity
- Increased need for affordable housing
- Plan revitalization strategies that does not displace current residents
- Concentrate revitalization efforts in small area for maximum impact
- Great need for safe, affordable green spaces
- Northside teen unemployment and drop out rates



Development Opportunities

- ► Ransom
- Burdick
- ► Willard
































Ransom









Westnedge









Burdick









Westnedge









Burdick









- Increase the number of resident owned businesses, particularly African American and Low Income residents.
 - Establish a Special Service Area (SSA) bounded by 600 hundred block of Willard, 400 block of Westnedge, 400 block of North, 100 block of Ransom, and the 200 block of Burdick. (Street in between will also be developed, (Rose, Reverend Wright Court, and Church)
 - Organize business and other resources to create jobs for youth and prepare them for careers in STEM.
 - Establish a Minority and Women Business Development Center

- Preserve existing housing and develop new housing to accommodate all levels of income and special needs
 - Encourage owners to reinvest in their properties
 - Establish partnerships with property owners to build new affordable housing
 - Provide intervention services for home-owners facing foreclosure, and provide financing and pre-purchase counseling for new home-owners.

- Make enjoyment of the arts, culture, and open spaces part of the Northside neighborhood way of life.
 - Inventory opportunities to add new parks/ green spaces
 - Develop community uses for available spaces
 - Create more arts and cultural programming

- Strengthen support system for health and social services, safety and workforce development
 - Expand youth programs to support education in entrepreneurship and S.T.E.M
 - Develop local communications vehicles to connect residents with each other and with service providers.
 - Establish Center for Working Families to connect residents with job training and placement, financial education, and other programs that increase household wealth.

Next Steps?

- Establish Northside Cultural District Committee
- Garner support from local, state, and federal officials
- Develop flexible financial plan
- Establish committees for specific assignments (Design Committee, Neighborhood Reinvestment, Events and Marketing, Organization)
- Perform due diligence:
 - Land assessment
 - Architects
 - Lawyers
 - Construction management company

Who Can Help

- Construction Financing
- Façade improvements on buildings or properties
- Resident Owned business incentives
- Marketing/branding
- Xxxxx
- XXXX

What do we want to happen?

Developer Qualifications

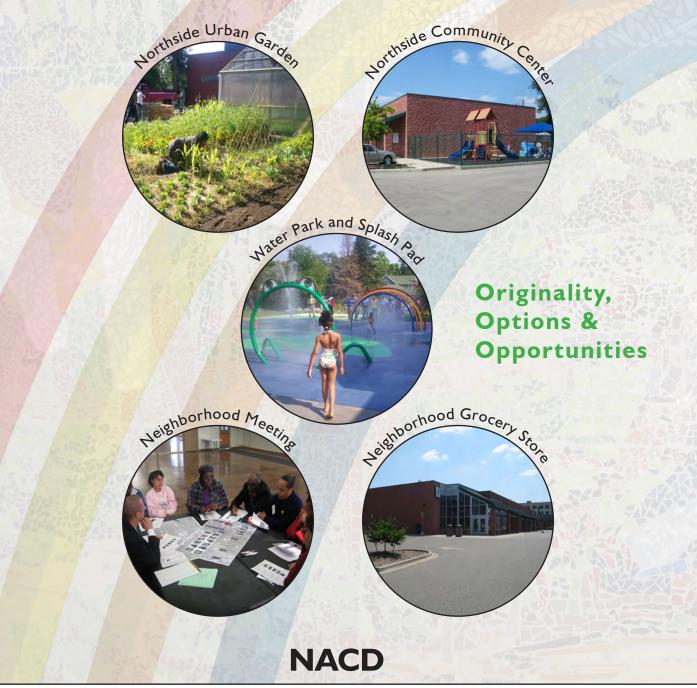
- Raised 3.7 million dollars to construct North Park Street Plaza, (phase I), a 26,000 square feet building
 - Which houses a grocery store, beauty supply business, and retail space? Secured an operator, hired construction management firm for development and responsible for oversight of the project.
- Raised 1.2 million dollars to construct Northside Skill Center, (phase II), a 9,600 square feet building which houses a childcare center, senior daycare facility, commercial kitchen, and NACD offices? hired construction management firm and responsible for oversight of the project.
- Raised over \$300,000 dollars to purchase land for the Urban Farmers Project, (phase III).
- Coordinate home heating program which provide windows, insulation and furnaces to low-income families.
- Successfully advocated for the construction of a 4 million dollar police/fire station in the neighborhood.

Invite questions discussion etc.

For close

Northside Neighborhood Plan

Commercial District & Park and Westnedge Gateway



Northside Association for Community Development

Northside Neighborhood Plan

Commercial District & Park and Westnedge Gateway

The Northside Association for Community Development Board of Directors

Charles Parker, President Catherine Taylor, Vice President Shirley Gordon, Treasurer Velma McCants, Parliamentarian Anthony Poplar Melba Fields-Parker Mildred Smith Tonya Hewitt Kattie Johnson Debra Harris-Fields Ruby Boards

Mattie Jordan-Woods, Executive Director

This Plan was prepared for NACD in partnership with the Local Initiatives Support Corporation.



August 2009

NACD

Northside Association for Community Development

Table of Contents

Chapter 1. Introduction	1
Chapter 2. 2005 Land Use Plan	2
Chapter 3. Future Land Use/Development Projects	10
Chapter 4. Commercial District/Northside Main Street	14
Chapter 5. Housing	18
Chapter 6. Recreation and Cultural Facilities	20
Chapter 7. Streetscape Enhancements	25
Chapter 8. Planning History and Success Stories	30
Chapter 9. Summary of Conditions	33

Maps

1. Focus Area	3
2. 2005 Land Use Plan Sub-Areas	4
3. Resident Input south	11
4. Resident Input north	12
5. Future Land Use	13
6. Parks	21
7. Neighborhood Conditions	35
8. Existing Zoning	36

Tables/Figures

1. Recreation Facility Layout Concept	22
2. Gateway Signage	25
3. Major Intersection Designs	25
4. Intersection Locations	26
5. Bike Lane Image	28
6. Design Guidelines	29
7. Northside Racial Composition	33
8. Northside Educational Attainment	33
9. Northside Age by Gender	33
10. Traffic Counts for M-331	34
11. Travel Means to Work	34
12. Housing Stability	34
13. Housing Vacancy	34

Appendix

1. Main Street Services and C	Commitments 37
-------------------------------	----------------

Introduction

Westnedge Avenue and Park Street are roadways owned by the Michigan Department of Transportation that connect US-131 directly to the entertainment, business and cultural center of the metropolitan area, downtown Kalamazoo. The streets traverse through the Northside neighborhood, known for being home to a number of parks, churches, and social service agencies. The Northside neighborhood is in the process of developing a vibrant and unique commercial corridor to serve the needs of Northside residents. This transition has taken place because of dedicated leadership, committed public and private institutions, and concerned residents.

The Northside neighborhood is served by the Northside Association for Community Development (NACD). NACD facilitated neighborhood planning meetings in 1995, 2000, 2005 and 2008 which culminated in several strategy documents and plans. For a detailed summary of earlier planning efforts, see Chapter 8. Resident needs expressed during earlier planning efforts have not changed much over time; and this Neighborhood Plan seeks to continue the community's current momentum and build upon these previous planning efforts.

For example, this plan includes the 2005 Land Use Plan and also supports and is consistent with all other neighborhood plans. In addition, a summary of goals, objectives and strategies is included relating to NACD's intent to improve and provide commercial areas, housing, recreational and cultural facilities, and streetscapes. A summary of earlier planning efforts and success stories resulting from those efforts is included; as well as a brief discussion on current trends and a summary of demographic figures to provide the reader with a snapshot impression of the Northside. In addition, a citizen input process was employed during this most recent planning process and public comment is summarized below.

Executive Summary of 2009 Resident Input

The NACD and its planning team facilitated two Neighborhood Update Meetings on March 24, 2009. One session was held early in the afternoon to accommodate those available during the lunch hour and the other was held in the evening to allow residents who worked during the day to participate. Sixteen people attended the afternoon session, while 20 people attended the evening session and shared their visions for the desired future of the community. The primary purpose of the meeting was to provide an opportunity for the public to present opinions on the

The Northside neighborhood is in the process of developing a vibrant and unique commercial corridor to serve the needsofNorthside residents.



Ransom Street at Park Street: some recent streetscape improvements reflect efforts made to date.



design, use, and economy of the area as the planning process is underway, rather than after plans and concepts are formalized.

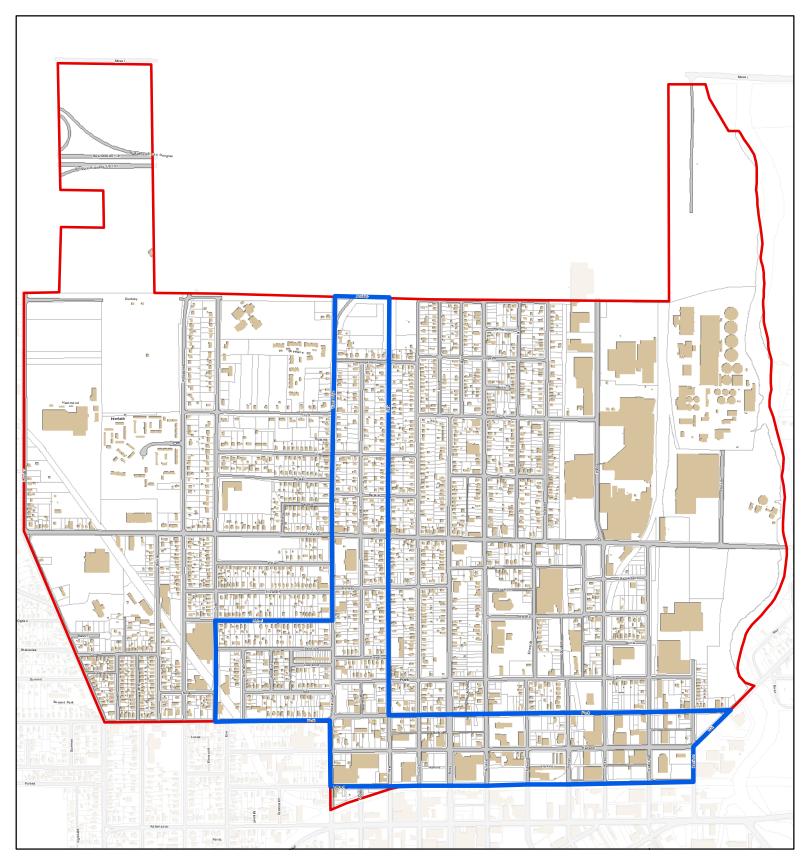
At the beginning of the Neighborhood Update Meeting, participants listened to a presentation summarizing resident objectives generated during past planning efforts and the efforts and achievements of the NACD in response to those objectives. Next, participants were asked to engage in a visual preference survey, reacting to images that reflect existing or potential neighborhood condition scenarios. Finally, participants split into two separate "roundtable discussion groups." Each group discussed the issues of Beautification, Land Acquisition and Development, Food Security, Physical Fitness, and Business Redevelopment. Participants answered a series of questions and identified improvement areas on a map. A summary of map mark-ups is shown on Map 3 and Map 4.

Important Themes

Several consistently important themes emerged from the two Neighborhood Update Meetings, including the need for:

- a skill center and tutor center, that would train youth and adults to increase job skills and enhance employment possibilities
- development of a designated commercial district between Westnedge and Harrison/Gull and North and Willard
- a multi-use recreation center, that could include roller-skating, go karts, fitness equipment, basketball, softball, boxing and a youth scout program
- **improved streetscapes**, including well-lit streets for pedestrians, pedestrian furniture, smooth sidewalk and street surfaces, street trees and landscaping
- assuring viable and thriving businesses in the neighborhood; and in addition, assuring that those businesses employ residents

This plan includes the policies and strategic action elements to help guide NACD, as well as public and private partners, in the effort to meet the needs expressed above and to improve the focus area as delineated on Map 1 on the following page.



Northside Association for Community Development

Legend



Focus Area - Residential & Commercial Districts

Northside Neighborhood Boundary

Map I Focus Area



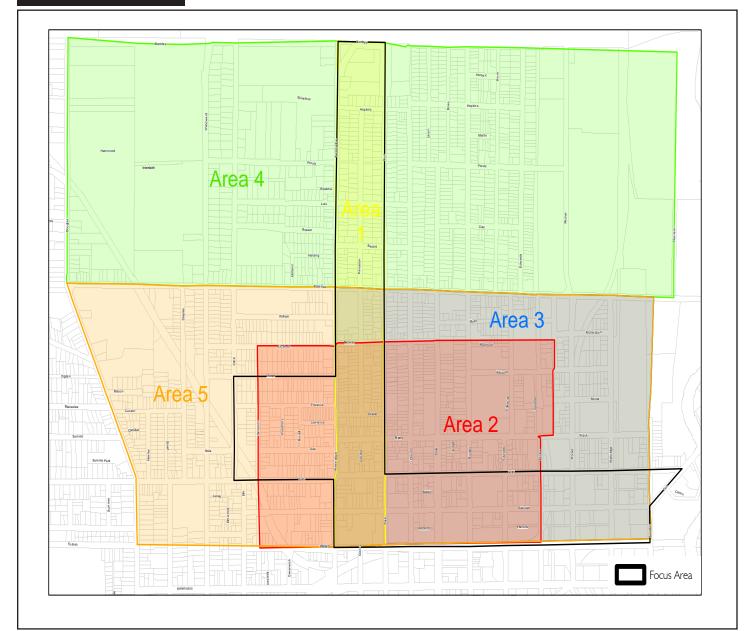


2005 Land Use Plan

In April 2005, the NACD Land Use Committee facilitated three community meetings to garner input from residents and stakeholders. This plan supports and includes this community input. A summary of the input is included on the following pages.

Sub-Area Planning

Participants in the 2005 planning process delineated five planning areas, as illustrated on Map 2 below. Each planning area corresponds to a unique set of wishes and objectives, as noted by the planning participants; and these wishes and objectives help to form the foundation for this Neighborhood Plan.



Map 2. 2005 Land Use Plan Sub-Areas

Housing

- Increase housing on Park Street
- Don't want to see businesses in front of homes
- Make homes look like homes, businesses look like businesses
- Repair/demolish apartments by Westnedge and Lawrence
- Provide opportunity and encourage homeowners next to vacant lots to purchase the lot
- Provide mortgage and home buying skills
- Convert old homes to museum/art centers

Public Improvements

- Better street signs
- Improve street signage (welcome, guide to businesses)
- Historical lighting along Westnedge and Park
- Homes historically preserved
- Develop cleaning program
- Need speed bump by highway
- Increased lighting
- Plant trees
- Improve walking area on Willard near RR tracks
- Green space/parks
- Improve overall appearance and cleanliness

Economic Development

- More businesses
- Make a directory of local businesses
- Strip malls, shopping centers
- Street fairs

Public Services

- Programs for youths
- Increase public safety presence
- Increase street cleaning (weekly)
- Safe, well-lit bicycle path

Special Groups

- Programs for youth
- Educate youth on available services
- Mentoring life skills for teens
- Better curb cuts for wheelchairs

- Roller skating rink
- Video store
- Shoe repair
- Cleaners
- Boutiques
- Laundromats
- Restaurants for family dining
- Different styles of restaurants including steak houses, chicken and buffets

Housing

- Mixed income houses between Willard and Frank
- Need program to renovate vacant homes
- Tear down abandoned properties
- Make landlords/homeowners more responsible
- Inclusionary housing zone (mix of all income levels)

Public Improvements

- Increased lighting
- Employment training facility
- Place trash cans in public areas/pick up on garbage day
- Improve curb cuts for wheelchairs
- Walking trail
- Museum (Northside history)
- Art Institute

Economic Development

- More stores
- Create training program to teach plumbing, electrical, painting, etc
- Support homeownership programs

Public Services

- Increase leaf/brush pick-up to deter blocked drains
- Get rid of overnight street parking ordinance
- Increase regulations for speeding
- Enforce littering codes
- Increase public safety presence

Special Groups

- Assign youth to pick up litter
- Encourage arts and culture for all ages and needs
- Teen recreation center
- Provide playground equipment/park activities for children with special needs
- Fix sidewalks and curbs for wheelchair bound residents

- Skating rink
- Water park
- Banquet hall
- Indoor track
- Fitness center
- Hardware
- Building supply
- Go carts
- Arcades

Housing

- Too many vacant lots
- Create an exterior paint program
- Get rid of bad tenants; i.e. drug dealers
- Build townhouses to replace demolished rentals
- Make landscaping similar
- Design new homes to look like older ones (in all areas)
- Build homes for seniors and handicapped

Public Improvements

- Create and put up signs to tell dog owners to clean up
- Walking trail in LaCrone Park
- More playground equipment in LaCrone Park
- More lighting

Economic Development

- Conference center/office building
- Refurbish abandoned factories
- Purchase abandoned factories
- Create training programs that partner with area businesses
- Co-op ventures to create jobs
- Youth training center at Frank and North Streets

Public Services

- Better lighting
- Fine property owners who do not remove snow from sidewalk
- Dispatch police faster

Special Groups

- Build gymnasium for youth
- Provide high-tech training for youth
- Develop programs to help youth
- Playground equipment for special needs children

- Entertainment complex
- Outdoor track
- Fun park (water, go cart, etc)
- Multi-use building
- Bowling alley

Housing

- Beautify/develop building across from Galilee Church
- Program to help homeowners get homes painted
- Help homeowners buy vacant lots next to them
- New housing should not be too intense/dense
- Replace rentals with rentals, so all can afford to live here
- Mixed housing (cost and types)

Public Improvements

- Remove fallen trees
- Bicycle trails
- Do not increase number of stores that sell liquor (set limits)
- Upgrade sidewalks
- Improve handicapped curb cuts
- Increased lighting
- Provide a place for seniors and children to walk
- Picnic tables at LaCrone Park
- Plant flowers in the park
- Reclaim park area behind Pattwood Apts
- More shopping opportunities
- Clean-up program
- Create sculpture/fountain at highway gateway

Economic Development

- Increase businesses
- Support existing businesses
- Improve light industrial area

Public Services

- Create center for driver's education
- Increase street cleaning
- More mailboxes/mail center
- Local recycling center
- Recycling education
- Repair broken sidewalks
- Place trash cans on every corner
- Fine landlords that continuously rent to drug dealers
- Sidewalks on Woodward

Special Groups

- Mentor programs for teens
- Babysitting course
- Hold contest for "gateway" sculpture/fountain design
- Create youth athletic leagues for all seasons and various sports

- Gas station
- Golf course
- Baseball field
- Drive-in movie theater
- Amusement park

Housing

• Harrison and North Streets - townhouses

Public Improvements

- Signs, directions to businesses, centers, etc
- Better street lights

Economic Development

- Vocational/technical skills center
- Purchase vacant property

Public Services

- More street lights
- Improve sidewalks on Frank Street
- More public safety patrol

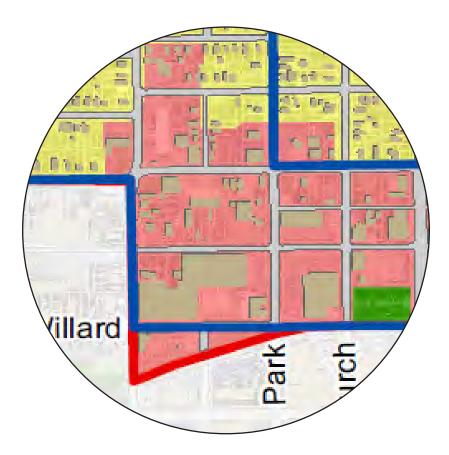
Special Groups

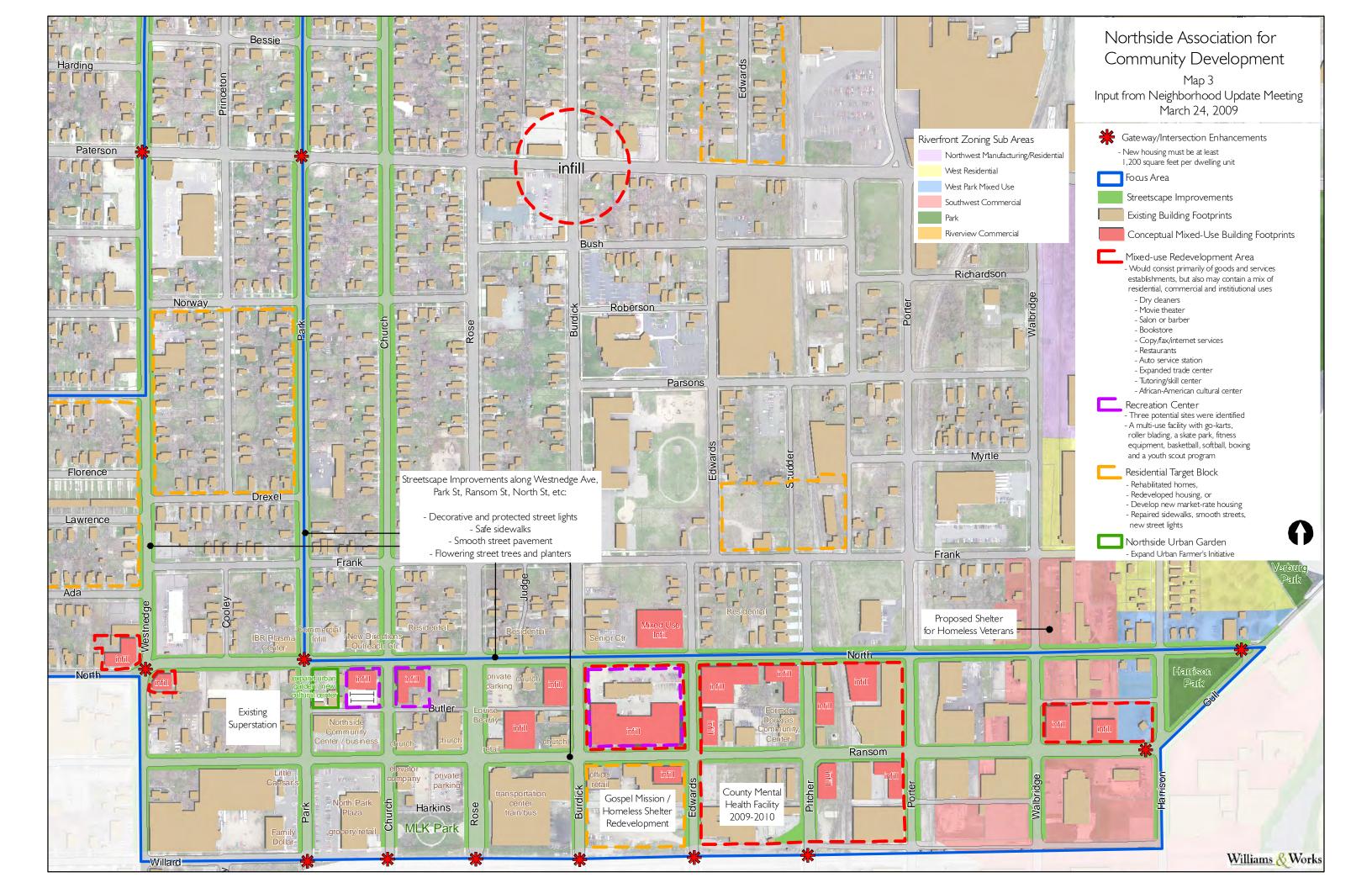
- Boys and girls club
- Programs for youth
- "Court house" type recreational center

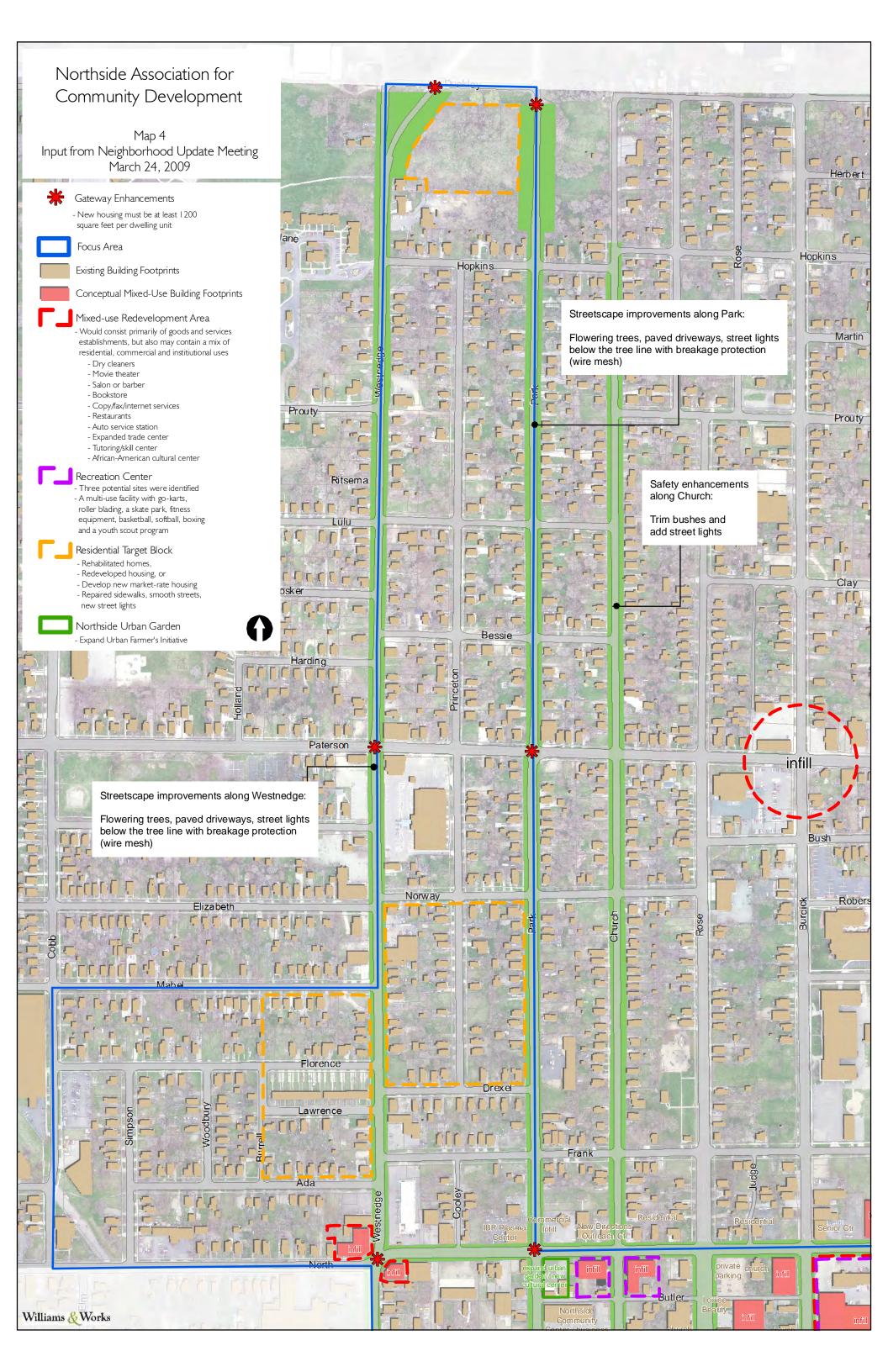
- Use available space for mixed uses, not only "light industrial," but also for housing, recreation, office space and retail. Name the whole complex after a worthy Northsider. Poll community for name.
- Rename a street

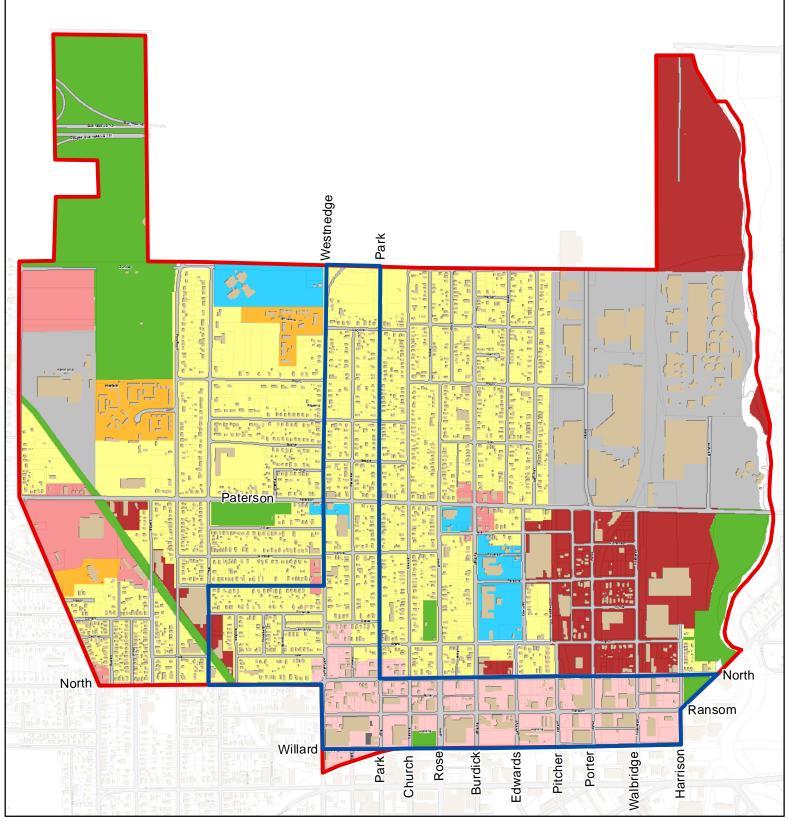
Future Land Use / Development Projects

The maps on the following two pages reflect desired future land uses and development projects and is supported with the strategic action items discussed in Chapter 4 through Chapter 7.









Northside Association for Community Development

Map 5 Future Land Use



Commercial District / Northside Main St

Neighborhoods with distinctive character, attractive streetscapes, and inviting gathering places within walkable proximity to a variety of retail establishments, personal services and cultural opportunities have an enhanced quality. When residential land uses are added to the mix, the neighborhood becomes livelier and even more livable. One key element of this plan is to encourage the redevelopment of the commercial district. The essential purpose is to proactively attract businesses and to facilitate the redevelopment of this area. Chapter 3 discusses commercial district revitalization.

As a result of NACD's efforts to revitalize the neighborhood, build upon previous successes and ongoing efforts, and to respond to resident input, a goal statement have been crafted. The goal is supported by specific objectives that, together with the goal, form the policy framework of this element of the plan. The goal is meant to portray a desired end, or the preferred condition of the Northside within the next ten years or so. It is intentionally general and is believed to be attainable through concerted effort. The objective statements are meant as more detailed milestones in the journey to achieve the larger goal. Other elements of this plan are also supported with goals and objectives.

Commercial District / Northside Main St Goal

The Northside will be a growing, redeveloping, vibrant neighborhood with viable businesses and industries that offer meaningful employment and foster a sustainable and high-quality community identity. The Northside will include a distinctive and well-defined neighborhood Main Street that acts as a regional destination with an attractive streetscape that serves the needs of residents and visitors as a hub of social and retailing activity.

Objectives:

- 1. Prepare and implement viable plans for mixed-use redevelopments in the neighborhood core by becoming a Michigan Main Street community; evaluating and promoting new economic development tools to retain and attract investment; and exploring alternative approaches to expand business attraction and retention efforts
- 2. Beautify the streetscape of key corridors, including sidewalk improvements, sidewalk lighting, street trees and other landscaping, pedestrian furniture, etc
- 3. Collaborate with the businesses, institutions and colleges desired for the area
- 4. Expand the Urban Farmer's Initiative
- 5. Create and annually re-evaluate a detailed marketing strategy on available property
- 6. Establish a program to create and promote a unique brand for the neighborhood, including signage and a sense of entry

The intent of this plan is to rejuvenate the community to provide a higher quality of life that offers "originality, options and opportunities" for the Northside's residents. Achieving this goal and the accompanying objectives will support that mission.

Following are some specific action steps that NACD should explore in working to revitalize the business corridor on the Northside.

Become a Michigan Main Street Community

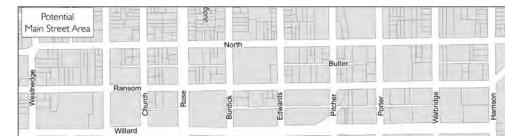
The Michigan Main Street (MMS) program provides technical support to communities who are targeting revitalization and preservation of their traditional commercial districts. The program began in 2003 and is affiliated with MSHDA, the National Main Street Center and the State Historic Preservation Office. MMS can assist NACD in establishing a local Main Street program; the potential benefits of establishing a program include:

- Create visually appealing and viable buildings
- Preserve historic architectural Improve community image resources
- Program is tailored to specific Attract new businesses community needs
- Create new jobs Strengthen tax base

Clearly, the purpose of the MMS program is far-reaching and can influence redevelopment on the Northside. MMS uses a 4-Point Approach in an effort to assure community involvement, comprehensive planning, economic development and historic preservation. The four "points" include:

• Design	rehabilitation of historic structures, appropriate new construction, design management systems, and long-term planning
• Economic Restructuring	convert unused space into productive property and diversify business base
Promotion	advertising, retail activities, special events, and marketing campaigns to foster investment and activity
• Organization	governing board and standing committees are volunteer-based, build consensus and divide responsibilities

This plan suggests NACD seek to form a local Main Street district on the Northside, roughly for the area delineated below. MMS staff provides services to communities at three different levels, which can be advantageous to achieving the goals throughout this plan. Each level is designed to assist in tackling increasingly more sophisticated revitalization efforts. Each level is based on the number of years a community has invested and includes services as well as "commitments." For example, for the initial year or two, Kalamazoo's Northside would be considered an Associate community; for the next five years, a Selected community; and after that, a Master community. The services and commitments offered and required are summarized more fully in appendix item #1.



MMS does not charge fees, but the process required by MMS will demand dollars. For example, Associate communities pay travel costs associated with required training sessions in Lansing. In addition, Selected communities must hire a full-time Main Street manager; and the community must fund the position and pay to run the program. Thirteen local MMS districts exist in Michigan today, including Muskegon, Niles, Grand Haven, Iron Mountain, Marshall, Boyne City, Old Town (Lansing), Clare, Howell, Calumet, Scottville, Manistee and Portland. Muskegon and Old Town (Lansing) are examples of funding the MMS program through grants and fundraisers.

MMS has specific eligibility requirements and application procedures that must be followed. To be eligible for a local Main Street designation, the proposed "district" must:

- Include a predominance of zero-lot line development. While all buildings within the district are not required to be constructed to the lot line, buildings within the district must be encouraged to be located on the front property line; and zoning must allow it.
- Have been planned and zoned for a minimum of 50 years.
- Include a certain level of historic buildings. Even though there is no predefined specific standard for how many buildings must be historic, MMS does require that a "certain" level of historic structures be observably present.
- Include a minimum of 20 parcels.

The business core of the Northside would apparently meet these prerequisites. MMS' application process begins every January with a workshop that explains the requirements and processes more fully. The City of Kalamazoo would need to endorse NACD's MMS application. This plan encourages NACD to work toward establishing a local Main Street designation on the Northside.

Engage in Redevelopment Planning

For the past 20 years, NACD has been a leader in facilitating real physical change on the Northside, and the market has generally followed. For example, after successfully overseeing the grocery store development, several adjacent private spin-off developments followed, as discussed later in the plan. Development proposals currently underway include the Gospel Mission redevelopment, a shelter for homeless veterans, and a Kalamazoo County mental health facility. These proposals will reuse properties and buildings and will begin to infuse the neighborhood core with more activity and the people involved will need restaurants, services and other support establishments.

Facilitating further redevelopment can begin with collaborating with the businesses and institutions that are being sought after; and collaborating with the incoming establishments to determine what services would benefit their employees. It will be important to create a marketing strategy on available property that chronicles the high level of pedestrian traffic in the neighborhood, NACD's success stories, and various details on available properties. Conducting a market study will also help determine what type of businesses the neighborhood can support.

There may be opportunities for technical and grant assistance in connection with the redevelopment of the neighborhood core. For example, the Economic Development Administration manages several Economic Development Assistance programs, where NACD would be an eligible entity that can apply for assistance in working to accelerate new business development. This option should be explored.

Michigan New Jobs Training Program

In keeping with expanding existing job training programs and providing jobs to neighborhood residents, NACD should explore the Michigan New Jobs Training Program in partnership with Kalamazoo Valley Community College (KVCC) and employers on the Northside and beyond.

The program allows employers, who are seeking to hire new employees, to work with a community college to identify training costs for new employees. The community college then engages in employee training and is responsible for assuring that the employer's training needs are being met.

The program provides a flexible funding mechanism that allows the employer to avoid paying for training of new staff. The community college would pay for new employee training, and the taxes normally paid by the employer on the employee's wages would be diverted to repay the community college. This economic development incentive should be promoted and discussions between employers and KVCC should be facilitated.

Housing

Chapter 5 of the plan lists goals and objectives pertaining to housing, neighborhood safety, and resident participation in the neighborhood revitalization process. This plan supports diverse, mixed-income communities comprised of housing stock that accomodates the needs of all abilities and lifestyles. This plan recognizes that improved actual and perceived safety, participation and sense of community can have an impact on the quality of life and the quality of the community.

The Northside is currently home to the largest concentration of social service organizations in Kalamazoo County. This includes large, sprawling complexes such as Interfaith Homes, Gladeshire, and Northwinds. While these complexes have historically met a regional need, this plan does not support additional similar developments on the Northside.

Additionally, this plan encourages the development of market-rate, single-family dwellings, a minimum of 1,200 square feet in floor area; that are designed consistently with the majority of homes on the block. The construction of homes that are smaller than existing homes on the same block, which do not match the architectural characteristics of existing homes, is explicitly discouraged.

Housing Goal

The Northside will be safe, clean and attractive; offering a variety of quality housing options.

Objectives:

- 1. Strengthen existing capacity to advocate for local needs
- 2. Construct market-rate, single-family housing with a minimum of 1,200 square feet of floor area that is harmonious with existing dwellings on the block
- 3. Petition the City for safety-related streetscape improvements, including sidewalk and street repair, where needed
- 4. Partner with appropriate agencies to develop and implement a program, or work to expand current programs, to repair and renovate blighted or unsafe properties and to remove those that are beyond renovation
- 5. Encourage new development that offers a broad range of housing choices formed in walkable patterns with distinctive, quality gathering spaces to promote neighbor interaction
- 6. Work with City to improve routine rental unit inspection

Public Safety Goal

Through increased public involvement, informed citizens, inter-agency cooperation, and increased public safety staff at the neighborhood level, Northside residents and businesses will enjoy an enhanced and comfortable level of public safety.

Objectives:

- 1. Investigate methods to shorten response times and to increase responses to complaints
- 2. Increase resident participation in the public safety process
- 3. Communicate regularly with public safety staff
- 4. Expand neighborhood patrolling and crime prevention programs

Resident Participation Goal

Current and future residents of the Northside will trust, understand and seek to participate in the community redevelopment process. Access to services will be convenient, flexible, responsive and streamlined to meet the needs of all segments of the community.

Objectives:

- 1. Attract and nurture talented, diverse and open-minded volunteers
- 2. Provide facilities and space for others to offer common or desired services within the neighborhood, such as tax return preparation, home ownership consultation, job training, etc
- 3. Establish programs to utilize electronic, face-to-face and other media to strengthen community awareness and involvement





These examples illustrate the type of new housing that may be desired on the Northside. The photographs depict new housing that complements architectural details of existing homes and contributes to a range of affordability.





Recreation and Cultural Facilities

During the planning process, residents identified a need for enhanced recreational and cultural facilities on the Northside. Planning participants recognized the breadth of existing parkland on the Northside, as shown on Map 6, and acknowledged that the Northside has one of the largest concentrations of park acreage in the City. However, several improvements to existing facilities, a multi-use recreation center, and a heritage center are desired.

Recreation Goal

Recreation facilities will meet the expectations of park users with continued improvements and enhanced amenities that are supported through inter-agency cooperation and heightened volunteerism.

Objectives:

- 1. Develop a multi-use recreation center
- 2. Establish volunteer day program for maintenance in parks
- 3. Improve existing facilities in neighborhood parks

Cultural Facilities Goal

The Northside will be host to a diverse range of public and private destinations for the arts that foster a quality community image and build upon the unique identity for the area. A heritage center will be developed that reflects the cultural history of the Northside.

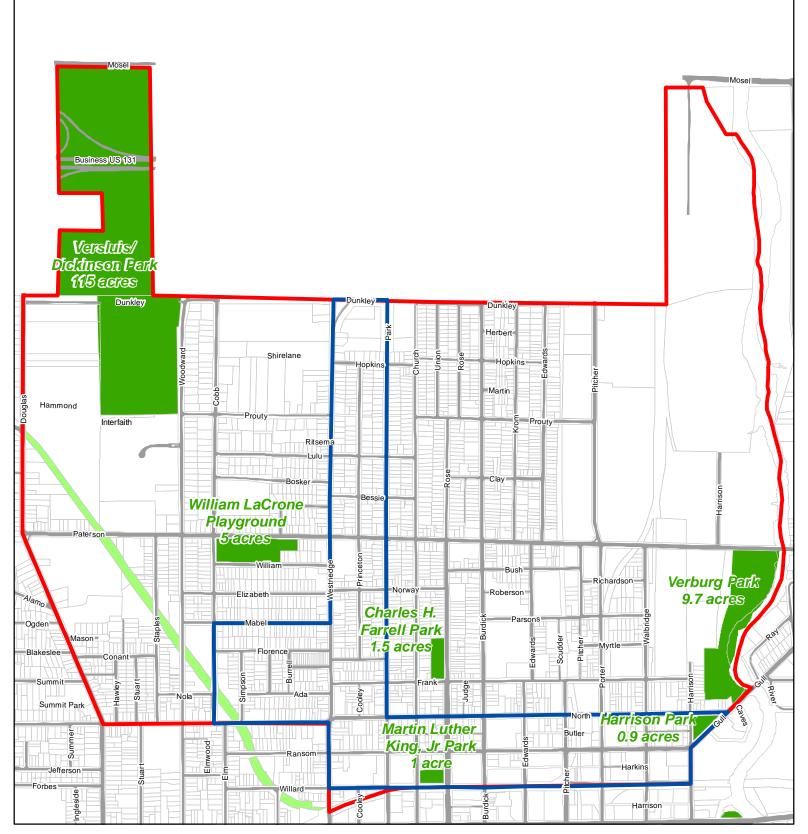
Objectives:

- 1. Identify cultural, historic and natural resources, and local traditions and artists
- 2. Work with the National Trust for Historic Preservation's Heritage Tourism Program and the Share Your Heritage Workshop program in engaging these resources
- 3. Partner with essential local entities in creation of an arts incubator to foster leadership and capacity

Multi-use Recreation Center Development

Residents identified the development of a multi-use recreation center as a priority, as the community is underserved with facilities that promote health. The general trend in neighborhood recreation centers is away from single-purpose facilities, which cater to one single activity. A multi-use facility can include fitness equipment, with some meeting rooms or space configured to accommodate civic or educational activities. Specifically, Northside residents are interested in a multi-use center that ideally would include roller-blading and skating, fitness equipment, basketball, softball, boxing and a youth "scout" program.

In planning for the recreation center, it will be important to maximize opportunity and access while ensuring that the broadest range of needs and physical abilities have been contemplated and planned for. In addition, the facility can also double as a job training and daycare establishment. Residents indicated that existing job centers or programs, although cherished, can be expanded to benefit more youth and to broaden training activities. Moreover, a daycare component would increase the likelihood that young families can participate in job training and fitness activities, thereby helping to ensure the long-term viability of the recreation center.



Northside Association for Community Development

Map 6 Parks



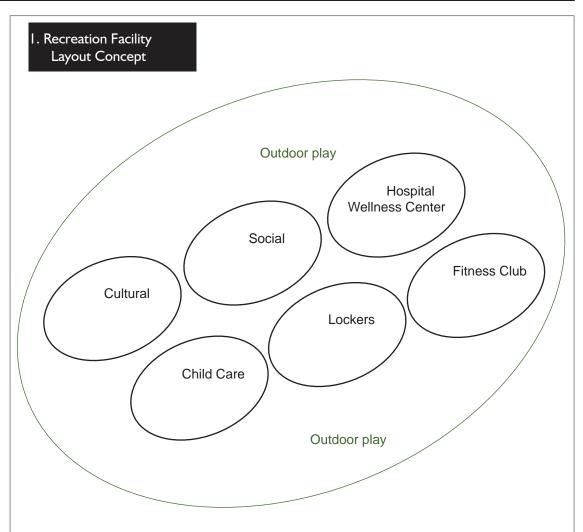
Northside Neighborhood Boundary



100007 40

Parks

Trails



Potential Funding Sources

Most recreation buildings and programs are funded by local governments via budgeted park department funds, special tax assessments, or general obligation bonds. Clearly, NACD, as a non-profit neighborhood association rather than a government that levies taxes, will need to be more creative. Funding creativity can include a combination of the following:

- Partnering with the City, where the facility becomes a fee-supported service of the Parks and Recreation Department, which means it does not use tax money to operate and generates its own revenue from user fees and any surplus revenue pays for debt retirement.
- Partnering with a local hospital, which can provide for construction costs if allowed to locate a satellite "wellness center" in conjunction with the fitness club element.
- Corporate sponsorship and the selling of naming rights.
- Partnering with the local branches of the YMCA, YWCA, the Boys and Girls Club and the Douglas Community Association.
- Partnering with the Kalamazoo Public Schools.
- Community fundraising and donations or low-interest loans from philanthropic foundations, the County or the City.
- City CDBG monies, which can sometimes be used for recreation; and NACD should petition the City to determine if this is a viable option.

- Partnering with LISC or some other entity that has available new market tax credits through the National Equity Fund; NACD can capitalize on its non-profit status to attain grant dollars to help fund any land acquisition, demolition and reconstruction that may be needed.
- The Michigan Natural Resources Trust Fund and the Land and Water Conservation Fund, which can provide financial assistance to the City to assist in the development of land for public outdoor recreation. Land Acquisition Grants may also be attainable for land acquisition and passive or active recreational projects.
- Commercial loans.
- The Hasbro Children's Foundation, which is known to support social services, health education programs and playground refurbishment or construction.

What is the process?

NACD will need a management plan that reflects priorities and operational alternatives; a marketing scheme to solicit membership; policies for energy efficiency and low maintenance facilities; and a framework for flexible, adaptable and multi-functional floor plans. In addition, the recreation center should be connected to the community and youth should play a major role in its development. Youth need safe and successful places to gather and be themselves; and they need permanent employment skill training. Youth need responsibility, and the authority to govern part of the decision-making process to embrace that responsibility. Following are several steps to developing a successful recreation center.

Identify the service area

A critical initial step is to determine the scope of the project and to identify the physical area targeted for use of the recreation center. This provides a geographic framework for data gathering and is necessary to determine the size and function of the facility. Part of this process will involve evaluating existing similar facilities nearby and whether those facilities are accessible to Northside residents.

Conduct an audit of existing facilities and programs

The second step should be analyzing the location, capacity and condition of existing similar services. For facilities, NACD should collect a floor plan of the buildings; utilization pattern by season and day; capacities in terms of power, equipment, and furniture; and transport linkages and connections. For programs that are not specific to any one facility, information to be gathered includes location(s), nature of the program, and various participant data including fees and the level of patronage.

Gather participation data

Various demographic data should be collected to determine the character of those families and individuals who the facility would be marketed to. This information can align the effort to develop a recreation center with the people in the neighborhood. Since new Census information will be published in 2010, it is suggested this step be delayed until then.

However, this phase should also include surveying potential users – the neighborhood or a broader group – to define which recreational services are most sought. Generally, exercise tends to be the number one use of a recreational facility; fitness areas are the top generator of income. Aerobics or dance programs are second; and gymnasiums are third.

Justify the need

NACD can justify the need for a neighborhood recreation center if it can determine, without limitation, that:

- A gap exists in recreational services on the Northside
- Existing facilities within the region do not meet needs of Northside residents
- A profile of the Northside reveals it is well-matched to the make-up of the proposed facility

Conduct stakeholder consultation

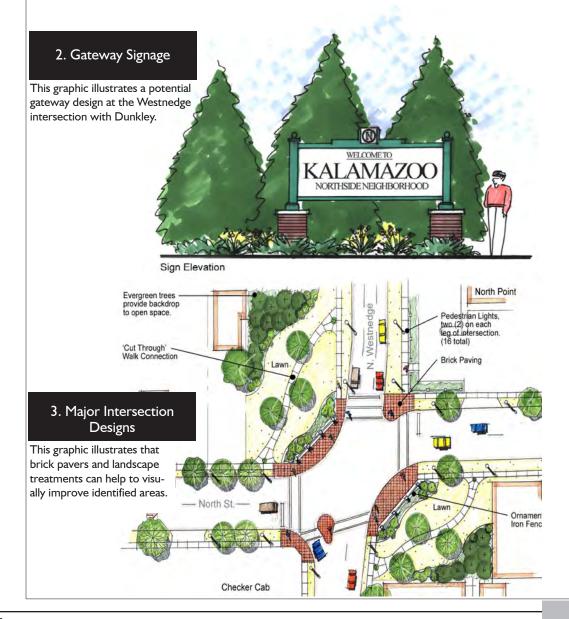
A communications tactic should be developed and implemented to engage the community and stakeholders to provide critical information as to the likely use of the facility. Stakeholders can help prepare the concept designs and cost estimates and funding sources.

Streetscape Enhancements

The focus area includes newly redeveloped commercial areas; industrial properties; residential uses; and institutional land uses. The predominant land use near the southern end of the planning area, or the core, is light industrial with scattered commercial, and some properties are vacant. While industry can generate tax base, some of the existing industrial buildings are deteriorating and some operations are not effectively screened. Moreover, several structures in the planning area appear boarded up or highly protected by security devices, telling visitors that the area may be dangerous. Based on resident input and on previous planning efforts, this plan encourages the beautification of key corridors, as follows.

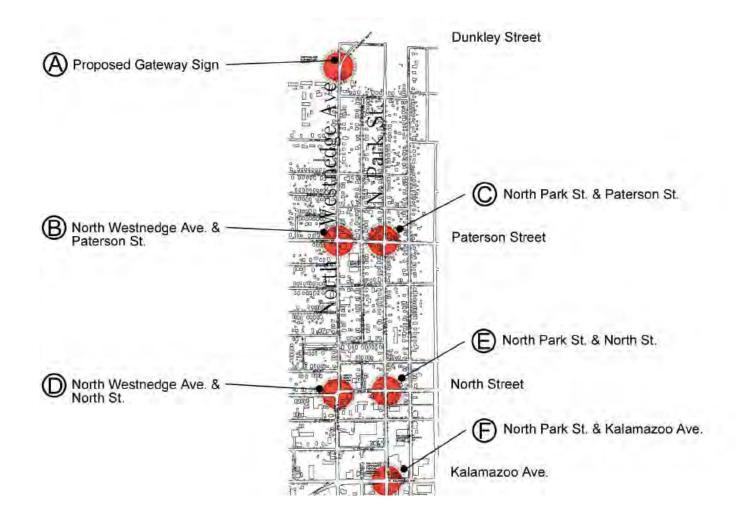
Establish "Gateways" at Key Intersections

The Northside is the gateway into Kalamazoo from the north; and as such, it deserves a stunning entry experience. This plan generally supports the gateway drawings prepared by O'Boyle, Cowell Blalock & Associates (OCBA) for the City of Kalamazoo in November 2006. Moreover, the resident participants in the public input process identified additional gateway areas that should be upgraded, as shown on Map 3 and Map 4. The design principals explored in OCBA's renderings can be applied throughout the planning area:



4. Intersection Locations

The image below, created by OCBA, depicts the locations where improvements are recommended. These areas generally coincide with the gateway areas identified in Map 3 and Map 4, although Maps 3 and 4 identify additional areas where gateways and intersections can be improved.



Enhance Key Corridors

The public identified Westnedge Avenue, Park Street, Church Street, North Street and Ransom Street as the most visible corridors, and the most in need, of visual and physical enhancement. The public realm of these corridors – consisting of the public road right-of-way – can be improved to enhance safety and aesthetics. For example, residents indicated that segments of sidewalk needed to be repaired and repaved to help ensure pedestrian safety; and that powerful landscaping and beautification schemes are needed to improve the look and feel of the overall community. Specifically, the plan to enhance streetscapes within the planning area includes the following.

- Benches, bicycle racks, comfortable bus stops with weather protection, and garbage containers can be used to humanize the streets.
- Segments of unsafe sidewalk can be repaired to encourage pedestrian movement, and brick pavers can be used in certain locations to complement older, more ornate buildings and add to the unique character of the neighborhood.
- Consistent with the OCBA intersection drawings, bulb-outs can be used to augment pedestrian safety by slowing motorized traffic, reducing pedestrian crossing distance, and improving visibility of pedestrians.
- Clearly delineated crosswalks can complete the pedestrian network on the Northside by designated space within the streets for people to use.
- Residents stated that lighting needs to illuminate the sidewalk, where people are, and that fixtures must be protected from vandalism via screen mesh or other means while being decorative.
- A planting program can be implemented to add flowering plants in visible locations to lend an appearance of pride and ownership. The current proposal to partner with Youth Opportunities Unlimited (YOU) in the installation of raised flower beds can be refined and implemented. Garden areas are also desired in vacant lots.
- Street trees can also improve appearance; provide shade; and separate pedestrians on the sidewalk from moving motor vehicles in the roadway.
- While these improvements are underway, the Northside can build upon its current identity in establishing a program to create and promote a "brand" for the neighborhood. This can be realized through signage, banners, consistent planting schemes, repetitive lighting fixtures, and/or certain new businesses.
- Residents also identified several segments of roadway that were in dire need of street and curb replacement and repair, because of excessive potholes or a general crumbling appearance.

It is also notable that the City of Kalamazoo's Brownfield Redevelopment Authority has begun engineering and design work for streetscape improvements and roadway geometrics for a portion of the Riverfront Redevelopment area near Harrison Street and Gull Street along the east boundary of the focus area. The purpose of this effort is to establish a unique sense of place for this area that is premised on sustainability, walkability, and innovative design techniques, such as road roundabouts. The triangular Harrison Park is included within the scope of this project. It will be important for NACD to be involved with this project to ensure that efforts are not duplicated, and where desired and appropriate, that efforts are coordinated, for the overlapping boundary.

Fund the Streetscape Beautification

- The Michigan Main Street (MMS) program, discussed later in the plan, offers design services to property owners within Selected communities. The MMS architect will complete up to fifteen designs in any Main Street community.
- The Michigan Department of Transportation (MDOT) Enhancement Program provides grants for pedestrian and bicycle facilities and improvements to existing facilities; and landscaping and other beautification within public rights-of-way. Generally, a minimum match of 20% is required and the City of Kalamazoo would need to apply for the grant on behalf of NACD. However, Westnedge Avenue and Park Street are state roads and as such, MDOT can allocate money for enhancement of these corridors. This grant program can fund street trees; planters; decorative light poles; decorative paving; and design elements that increase pedestrian safety, such as the bulb-outs recommended in several of OCBA's drawings.

MDOT funds had been designated for Westnedge Avenue sidewalk safety improvements at some point in the past, but the monies were used elsewhere for a variety of reasons. NACD should investigate whether this money is still available, or petition the City to apply for new Enhancement funds.

- Kalamazoo's Neighborhood Development Division administers the Community Development Block Grant (CDBG) program. The funds can help to pay for street improvements, including resurfacing, and also landscaping enhancements within the right-of-way.
- NACD can work with the Community Forestry Grant program to plant additional trees along key corridors. The program provides technical assistance to entities that wish to plant and maintain street trees. Grants of up to \$20,000 may be awarded by the Forest, Mineral and Fire Management Division of the Michigan Department of Natural Resources. NACD can apply for this grant to help "green" certain street segments.
- Bikes Belong Coalition (BBC) grants may be available for bicycle facility development and education-related projects. BBC's mission is to assist in increasing the number of people who regularly use bicycles as alternative transportation, and to promote safe, "complete" streets, or streets that are designed for equal use among motorists and bicyclists. OCBA's concept drawings include bike lanes along Westnedge Avenue and Park Street, as shown below.

5. Bike Lane Image



• Tax increment financing is another potential funding mechanism that, if sought after, will require collaboration among a variety of affected entities, including property owners, the City, the County and other taxing jurisdictions levying taxes within a specified area. Tax increment financing could be implemented via a Corridor Improvement Authority (CIA). A CIA can capture tax increment dollars and use the capital to physically improve a specified area that is generally identified as an aged commercial corridor that has experienced considerable disinvestment. Michigan Public Act 280 of 2005, as amended, sets forth the process to create a CIA and the eligible improvement activities.

Promote Design Guidelines

To enhance the streetscape of the core area and to foster a bustling neighborhood center, immediately adjacent to downtown Kalamazoo, design guidelines should be encouraged. These guidelines can be incorporated into the City's Master Plan and memorialized into the City's Zoning Ordinance.

Some existing sites have a suburban appearance, with parking lots in the front yard and buildings set far back from the sidewalk. This communicates that portions of the Northside are meant for automobiles – not people. Some of the older, more historic portions of the core display the characteristics of a people-centered community, with large windows over-looking the sidewalk, buildings built to or near the right-of-way line, high-quality building materials with unique attention to detail, and primary entrances opening up to the sidewalk. These attributes should be promoted and new development should be consistent with this pattern.

6. Design Guidelines Building materials should be diverse to creates a unique streetscape, enhancing the neighborhood's character Bulb-outs increase pedestrian safety 1000000 Buildings should be built to right-of-way line Street trees enhance pedestrian experience, create a Ground floor should be at least 75% transparent welcoming and unique streetscape On-street parking provides convenient access, additiona pedestrian safety barrier Parking should be located behind buildings Improve appearance of parkin lots with landscaped islands Street trees can effectively screen parking lot from adjacent properties



Planning History and Success Stories

Previous Plans

When planning for the future, it is appropriate to review the existing planning documents for benchmarking purposes. Reviewing existing plans helps to measure success and to determine whether expressed current policies reflect the most recent concerns and issues.

Since 1995, Northside residents have attended many Town Hall Meetings to share opinions about the needs and desires of the community. NACD has facilitated planning meetings in 1995, 2000, 2005, and 2008. Needs and desires have included the following development projects and land uses:

- A neighborhood grocery store, water playground, internet and copy shop, urban produce garden, bowling alley, skating rink, an automobile service station, and a laundromat/dry cleaner establishment
- Installation of street lighting along certain segments of roadway

Many other projects have been identified by residents, most of which relate to improving the look and cleanliness of the neighborhood and job creation; and these goals have been chronicled in documents such as the 2005 Neighborhood Strategy planning document. The strategy document included many objectives. The objectives were listings of land uses or programs that should be developed in no more than a 5-year period. The objectives include the creation of:

- A Roof and Furnace Program
- An Employment Training Program
- A Housing Rehab Services Program
- •An Urban Garden Program
- Home Heating Assistance
- Property Purchase and Cleanup
- Social Gathering Events



Northside Community Center



Northside Urban Garden



Response to Resident Needs

The NACD has accomplished many of the objectives listed in that 2005 strategy document, and there are earlier success stories, as well. In response to resident needs, NACD developed a 3-tiered phasing plan, including:

- Phase 1. Northside Grocery Store
- Phase 2. Northside Community Center
- Phase 3. Northside Urban Garden

Phase I. Northside Grocery Store

The opening of North Park Street Plaza in 2003 was the rewarding culmination of 10 years of effort. Residents had been vocal about the need for more retail opportunities for about 20 years, and with the assistance of various public and private entities and individuals, the NACD coordinated the development of the North Park Street Plaza. The 29,000-square foot building includes a beauty supply store, a substance abuse counseling center, and a sickle cell anemia office, with a Felpausch grocery store as the anchor. This development resulted in the demolition and cleanup of abandoned industrial buildings and the creation of 30 jobs, 18 of which went to low-income individuals.

Phase 2. Northside Community Center

Another important achievement for the Northside was realized in 2004, with the construction of a 9,600-square foot building that provides space for the NACD offices, a community room, a child care center and senior care center, and a commercial kitchen. Eight jobs were created as part of this undertaking. Spin-off private development resulted across from the grocery store and Northside Community Center, as well, including a new Family Dollar and Little Caesar's in 2005 and 2006.

Phase 3. Northside Urban Garden

A gardening program was established in 2007 to instruct Northside residents on growing fruits and vegetables. This development involved the conversion of a dilapidated structure to an outdoor garden space; and a second structure was rehabilitated to house youth activities and to help cultivate a variety of edible fruits and vegetables.



Spray Park

A water playground opened near the intersection of Florence Street and Burrell Street in the summer of 2008. The recreational facility's \$200,000 cost was funded by numerous private donors, businesses, local foundations, the NACD, and the Downtown Kiwanis Club. The City of Kalamazoo donated the two vacant lots on which the park is located. The park is designed to accommodate 40 children between the ages of 5 and 12, and includes unique spray fixtures that will entertain children and help keep them cool during blistering summer months. Spray fixtures are on timers so that the park is automatically operational daily from 10:00 AM to 9:00 PM, except the sprayers turn off when movement is not detected for a period of time. NACD and the Downtown Kiwanis Club fund maintenance and operating expenses estimated at \$10,000 annually.

Acquisition and Demolition

In 2008, NACD purchased several residential properties that have been considered eyesores, near the corner of North Street and Church Street. Several homes were demolished and cleared, to make way for a new development. This activity directly correlates with resident desires to establish a property purchase program.

Other Accomplishments

The same year the spray park opened, a new City of Kalamazoo public safety super station was constructed at the corner of Ransom Street and Park Street. This development resulted in cleanup of another eyesore property and brings necessary public safety services closer to Northside residents. NACD has also established a home heating assistance program and facilitates annual Halloween and Christmas parties, and various informational meetings for residents. Finally, additional street lighting was installed along Church Street to increase visibility and safety.

Summary of Conditions

The purpose of this section of the plan is to provide a brief overview of demographic composition and a summary of housing and other trends within the planning area. The data shown on the following pages reflects 2000 United States Census data for the Northside neighborhood. The data encompasses Census Tracts 2.02 and 3, Kalamazoo County, Michigan. These block groups generally parallel the boundaries of the Northside neighborhood.

Community Characteristics

The Northside is home to 5,776 people, and is thus approximately 7% of the City of Kalamazoo's total population of 77,092.

A plurality of Northside residents, or about 80%, is African American. Over one-quarter of the city's African American population resides on the Northside. While this will not influence land use and redevelopment in the community, it does reflect the cherished diversity in the broader city.

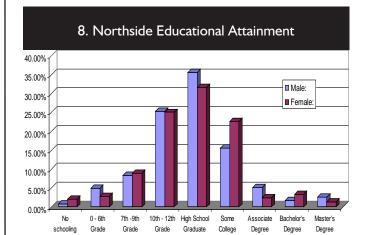
7. Northside Racial Composition

Black or African American alone	80.92%
White or Caucasian alone	6.23%
Two or more races	5.49%
Hispanic or Latino	4.17%
American Indian and Alaska Native alone	0.31%
Native Hawaiian and Other Pacific Islander	
_alone	0.00%
Some other race alone	2.29%

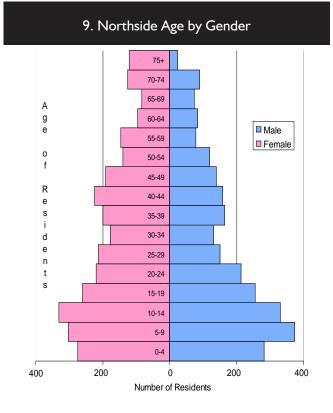
The median household income for Northside residents and the City of Kalamazoo are \$21,999 and \$31,189, respectively. The median family income is \$21,972 for the Northside and \$42,438 for the city.

Thirty-eight percent of Northside households include children under 18 years old; 21% have children under 6 years old. These figures are similar for the city overall. The average household size is 2.955 persons per household on the Northside, and 2.31 persons for the city overall.

Approximately 60% of Northside residents 25 years or older are high school graduates; 27% of residents have completed some college; and over 8% has received an Associate's degree.



The median age for a City of Kalamazoo resident is 26.2 years; while the median age for the United States as a whole is 36.4. The relatively young population in the city likely reflects the higher learning institutions in the community, such as Kalamazoo College and Western Michigan University. For the Northside, the median age of residents is 26.5 years, similar to the City overall.

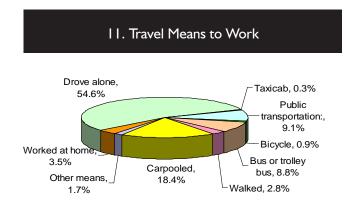


Traffic Counts and Commuting Patterns

The table shows falling traffic counts between 2003 and 2007 along both Park Street and Westnedge Avenue, known as M-331 to MDOT. The loss in vehicles per day is minor and may be reflective of population decline in the City of Kalamazoo since all major thoroughfares have experienced a drop in the number of daily vehicles, according to MDOT.

10. Traffic Counts for M-331 (average vehicles per day)				
	Park S	Street	Westned	ge Avenue
	South of	North of	South of	North of
	Paterson	Paterson	Paterson	Paterson
2007	8300	4500	8300	4400
2006	8400	4500	8300	4400
2005	8900	4600	8800	4600
2004	9000	4700	8800	5100
2003	8900	4600	8800	5100

For example, W. North Street between N. Church Street and N. Rose Street experienced 6,634 vehicles per day in 2000, but only 4,046 vehicles per day in 2008, a 39% decline. W. Patterson Street between N. Church Street and N. Rose Street experienced 8,880 vehicles per day in 2006, but only 7,473 vehicles per day in 2008, a 16% decline. However, Harrison Street between E. Harkins Court and Gull Road experienced a 30% increase in traffic counts: 5,018 vehicles per day in 2003, and 7,145 vehicles per day in 2008.



Approximately 55% of Northside residents over the age of 16 drove to work alone, compared to 74% of Kalamazoo residents overall. Alternative means of transportation appear to be abundant on the Northside, with almost 18% of residents indicating the use of alternative public transit or buses to travel to work. Comparatively, only 2.8% of the City overall reports utilizing public transit to travel to work. While the Northside is largely auto-dependent, alternative means are available to residents of the neighborhood.

Housing

At the 2000 Census, the rate of homeownership in the neighborhood was similar to that of the city overall, as table 6 indicates. Table 7, however, indicates that housing vacancy was 5 percentage points higher in the Northside than in the broader city. This may be a result of the weakening housing and renter markets, or may be an indicator of neighborhood instability.

12. Housing Stability			
	Owner-Occupied	Renter Occupied	
Northside	46.71%	53.29%	
Kalamazoo	47.81%	52.19%	

13. Housing Vacancy			
	Occupied	Vacant	
Northside	87.17%	12.83%	
Kalamazoo	92.54%	7.46%	

A total of 2,299 dwelling units exist on the Northside, 64% of which are detached, single-family homes. About 11% of Northside dwellings are 2-unit structures; 14% are 3- or 4-unit structures; and 6% of dwellings are located in buildings with 5 or more units. The median year that Northside housing structures were built was 1945; with 38% of structures built before 1939. The median year that housing structures were built in the entire city is 1956, illustrating that the Northside housing stock is 10 years older than that of the city on average.

Map 7 depicts the Northside via use of pictures; and Map 8 illustrates the various zoning districts that currently determine land use and development patterns on the Northside.













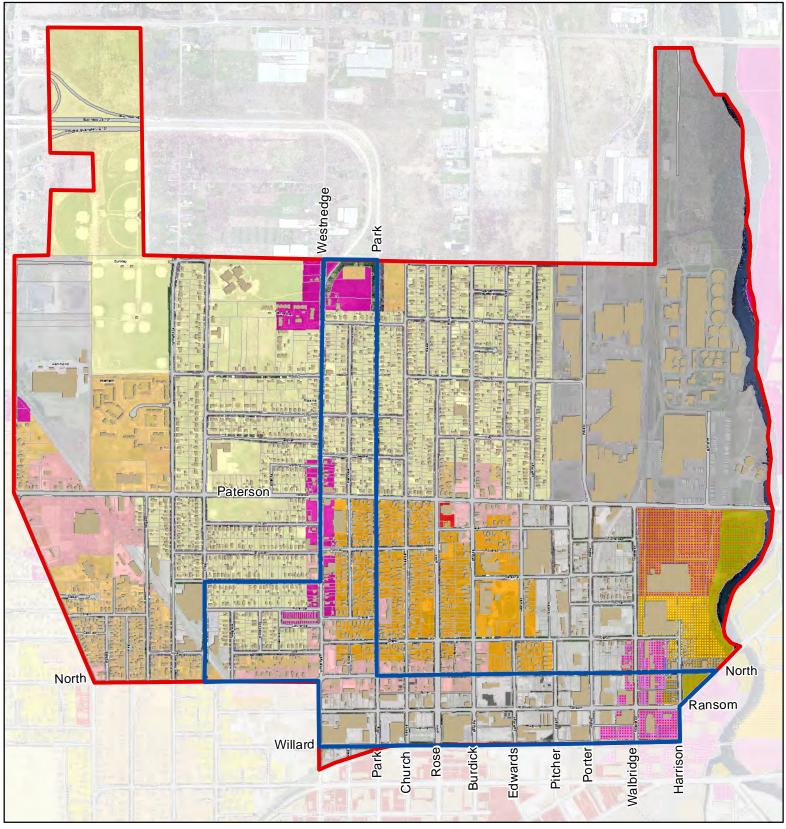












Northside Association for Community Development







Appendix #1

Main Street Services and Committments

MMS staff provides services to communities at three different levels. Each level is designed to assist in tackling increasingly more sophisticated revitalization efforts. Each level is based on the number of years a community has invested and includes services as well as "commitments," as follows:

 Associate – I to 2 Years Services available to Associate Communities Orientation Webinar Main Street Basic Training Organization / Promotion 101 Training Economic Restructuring / Design 101 Training Main Street in Practice MMS Quarterly Trainings MMS Listserv 	 Commitment by Associate Communities Participate in all Associate level services provide within two (2) years Attendance at Basic Training required Attendance at a minimum of two (2) trainings per year Attendance at one (1) quarterly forum per year Submit biannual reports to MMS Must attend all training before applying for the Selected level
 Selected - 5 Years Services available to Selected Communities MMS Orientation (L) Reconnaissance Visit (C) Manager Selection Assistance (C) Board Training (C) Manager Training (L/C) Committee Training (C) Main Street Building Basics - incl. Green Principles (C) Design Services - fifteen Work Plan Development Training (C) Volunteer Development Training (C) Market Study - incl. Downtown Housing & Population Recruitment Strategy (C) Resource Team (C) MMS Quarterly Trainings Annual Program Evaluations (C) Accreditation w/ the National Main Street Center MMS Listserv National MS Conference Registration Resource Library Materials MMS Road Signs Accredited Technical Assistance Training (C) Entrepreneurship Training (L) Real Estate Development Training (L) 	 Commitment by Selected Communities Employ a full-time Main Street Manager who w coordinate and facilitate the work of the progra Establish and maintain an active Board of Directors and Committees using the Main Street 4-Point Approach Participate in all trainings and services provided by the MMS program Fund the local Main Street program through be public and private partnerships at a level allowin for the full operation of the program Submit monthly reports to the MMS program Maintain a membership with the National Main Street Center network Meet accreditation standards set by National M Street Center by the fifth year
 Master - +6 Years Services available to Master Communities Committee Training (C) Main Street Building Basics Training (C) Board Training (C) MMS Quarterly Trainings MMS Listserv Biennial Program Evaluation (C) Mentoring Opportunities Eligible for Seat on MMS Advisory Committee Accreditation w/ the National Main Street Center Invited to attend all training opportunities in Associate and Selected communities Manager Selection Assistance Manager Training (C) 	Commitment by Master Communities Continuation of commitment required for Selected Communities Must have successfully completed services provided to Selected Communities Meet accreditation standards set by National M Street Center Location: (L) - in Lansing (C) - in Community